

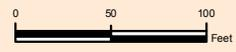
Zoning Case Notification Plan
Case Z2017125 HL

Data Source: City of San Antonio Enterprise GIS, Bejar Metro 911, Bejar Appraisal District
 *This document is a preliminary map and does not constitute an official zoning map. The City of San Antonio reserves the right to amend or modify this map at any time without notice. This map is for informational purposes only and should not be used for legal purposes. For more information, please contact the City of San Antonio Planning and Zoning Department at (210) 204-2000.
 If you are an affected property owner, you may wish to contact the City of San Antonio Planning and Zoning Department at (210) 204-2000 for more information.
 *This map is not a warranty or representation of any kind. The City of San Antonio is not responsible for any errors or omissions on this map.

Map file location: W:\GIS\ADpts\and\Offices_FY2015_2018\DevelopmentServices\Zoning\Z2017125 HL\103 Frío City Rd.mxd
 Map Last Edited: 1/9/2018
 PDF Filename: 17030208.pdf

Legend

- Subject Properties (Red outline) (.135 Ac.)
- 200' Notification Area (Red dashed line)
- Current Zoning (Blue text)
- Requested Zoning Change (Red text)
- 100-Year DFIRM Floodplain (Blue hatched area)



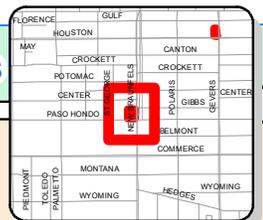
103 FRIO CITY RD.



Zoning Case Notification Plan
Case Z2017125 HL

Legend

- Subject Properties (4309 Ac.)
- 200' Notification Area
- Current Zoning **TEXT**
- Requested Zoning Change **(TEXT)**
- 100-Year DFIRM Floodplain



Data Source: City of San Antonio Enterprise GIS, Bexar Metro 911, Bexar Appraisal District
 This document is a preliminary map. It is not intended to be used as a legal document. The City of San Antonio is not responsible for any errors or omissions in this map. The City of San Antonio is not responsible for any damages, including consequential damages, arising from the use of this map. The City of San Antonio is not responsible for any damages, including consequential damages, arising from the use of this map. The City of San Antonio is not responsible for any damages, including consequential damages, arising from the use of this map.

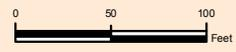
201 N. NEW BRAUNFELS AVE.





Zoning Case Notification Plan
Case Z2017125 HL

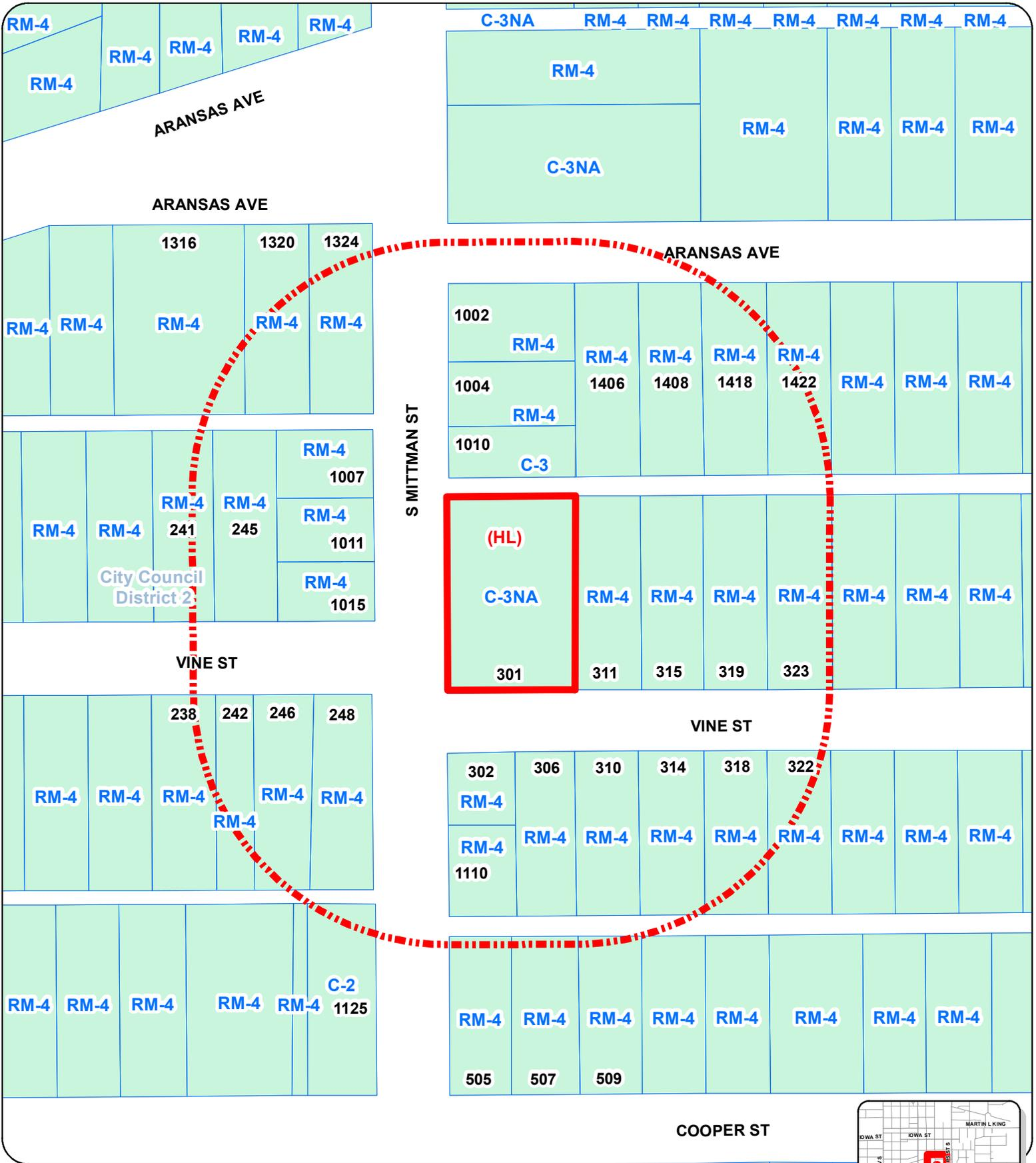
- Legend**
- Subject Properties (0.0978 Ac.)
 - 200' Notification Area
 - Current Zoning **TEXT**
 - Requested Zoning Change **(TEXT)**
 - 100-Year DFIRM Floodplain



Data Source: City of San Antonio Enterprise GIS, Bejar Metro 911, Bejar Appraisal District
 This document is a public information product prepared by the City of San Antonio. It is provided for informational purposes only and does not constitute a contract or any other legal instrument. It is subject to change without notice and is not intended to be used for any purpose other than that for which it was prepared. The City of San Antonio is not responsible for any errors or omissions in this document. The City of San Antonio is not responsible for any damages, including consequential damages, arising from the use of this information. The City of San Antonio is not responsible for any damages, including consequential damages, arising from the use of this information. The City of San Antonio is not responsible for any damages, including consequential damages, arising from the use of this information.

227 ARANSAS AVE





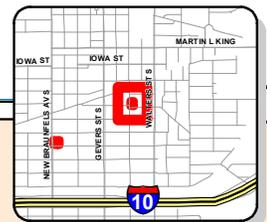
Zoning Case Notification Plan
Case Z2017125 HL

Data Source: City of San Antonio Enterprise GIS, Bexar Metro 911, Bexar Appraisal District
 This document is a public information system provided by the City of San Antonio. It is not intended to be used as a legal document. The City of San Antonio is not responsible for any errors or omissions in this document. The City of San Antonio is not responsible for any damages, including consequential damages, arising from the use of this information. The City of San Antonio is not responsible for any damages, including consequential damages, arising from the use of this information. The City of San Antonio is not responsible for any damages, including consequential damages, arising from the use of this information.

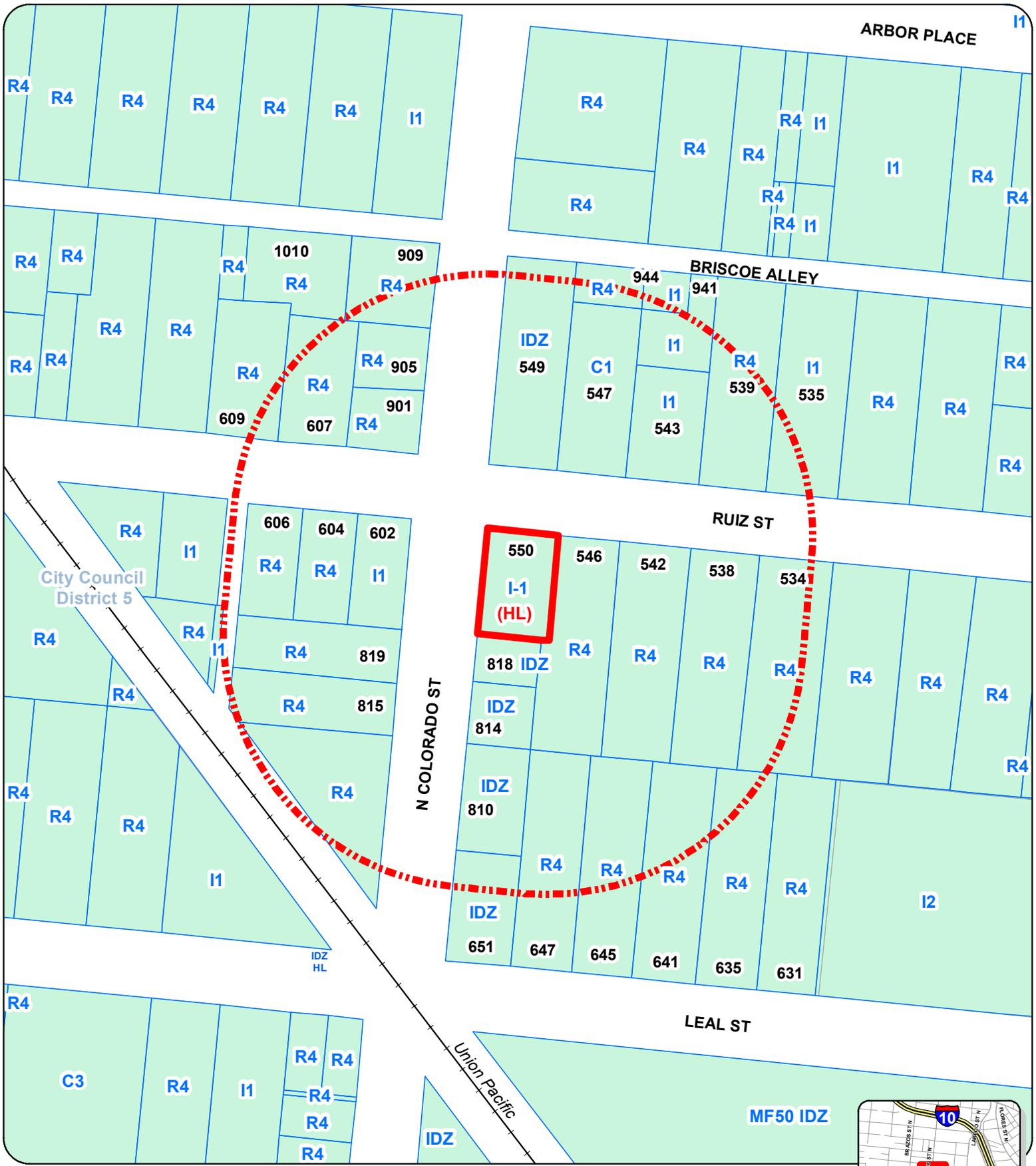
Map file location: W:\GIS\ADptsAndOffices_FY2015_2018\DevelopmentServices\Zoning\Z2017125 HL\301 Vine St.mxd
 Map Last Edited: 1/9/2018
 PDF Filename: 17033026.pdf

Legend

- Subject Properties (Red outline) (.3513 Ac.)
- 200' Notification Area (Red dashed line)
- Current Zoning (Blue text)
- Requested Zoning Change (Red text)
- 100-Year DFIRM Floodplain (Blue hatched area)



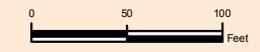
301 VINE ST.



Zoning Case Notification Plan
Case Z2017125 HL

Data Source: City of San Antonio Enterprise GIS, Bexar Metro 911, Bexar Appraisal District
 *This document is a notification of a proposed zoning change. It is not a final decision. The City of San Antonio reserves the right to change the zoning of any parcel at any time.
 City of San Antonio Planning Services Division, 115 S. Bledsoe St., 11th Floor, San Antonio, TX 78205
 Phone: (210) 204-6000
 Website: www.sanantonio.gov
 Map file location: W:\GIS\Development\GIS_FY2015_2018\DevelopmentServices\Zoning\Z2017125 HL\550 Ruiz St.mxd
 Map Last Edited: 1/9/2018
 PDF Filename: 17030208.pdf

- Legend**
- Subject Properties (.1076 Ac.)
 - 200' Notification Area
 - Current Zoning **TEXT**
 - Requested Zoning Change **(TEXT)**
 - 100-Year DFIRM Floodplain



550 RUIZ ST.



Zoning Case Notification Plan
Case Z2017125 HL

Legend

- Subject Properties (HL) (.0785 Ac.)
- 200' Notification Area
- Current Zoning **TEXT**
- Requested Zoning Change **(TEXT)**
- 100-Year DFIRM Floodplain



Data Source: City of San Antonio Enterprise GIS, Bejar Metro 911, Bejar Appraisal District
 This document is a public information product prepared by the City of San Antonio. It is provided for informational purposes only and does not constitute an offer of insurance or any other financial product. The City of San Antonio is not responsible for the accuracy or completeness of the information contained herein. The City of San Antonio is not responsible for the accuracy or completeness of the information contained herein. The City of San Antonio is not responsible for the accuracy or completeness of the information contained herein.
 Map File Location: W:\GIS\Development\GIS_FY2015_2018\DevelopmentServices\Zoning\Z2017125 HL\820 Fredericksburg Rd.mxd
 Map Last Edited: 1/9/2018
 PDF Filename: 17030208.pdf

820 FREDERICKSBURG RD

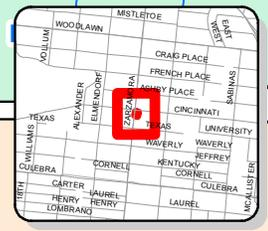




Zoning Case Notification Plan
Case Z2017125 HL

Legend

- Subject Properties (0.0837 Ac.)
- 200' Notification Area
- Current Zoning **TEXT**
- Requested Zoning Change **(TEXT)**
- 100-Year DFIRM Floodplain



Data Source: City of San Antonio Enterprise GIS, Bexar Metro 911, Bexar Appraisal District
 This map is a representation of the information provided. It is not a warranty of accuracy or completeness. The City of San Antonio is not responsible for any errors or omissions. The City of San Antonio is not responsible for any damages, including consequential damages, arising from the use of this map. The City of San Antonio is not responsible for any damages, including consequential damages, arising from the use of this map. The City of San Antonio is not responsible for any damages, including consequential damages, arising from the use of this map.

850 CINCINNATI AVE

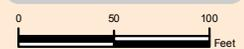




Zoning Case Notification Plan
Case Z2017125 HL

Legend

- Subject Properties (2312 Ac.) ———
- 200' Notification Area - - - - -
- Current Zoning **TEXT**
- Requested Zoning Change **(TEXT)**
- 100-Year DFIRM Floodplain ▨▨▨▨



Data Source: City of San Antonio Enterprise GIS, Bejar Metro 911, Bejar Appraisal District
 This document is a public information product prepared by the City of San Antonio. It is provided for informational purposes only and does not constitute an offer of any financial product or service. The City of San Antonio is not responsible for any errors or omissions in this document. The City of San Antonio is not responsible for any actions taken based on this document. The City of San Antonio is not responsible for any actions taken based on this document. The City of San Antonio is not responsible for any actions taken based on this document.
 Map file location: W:\GIS\GISApps\GISApps_FY2015_2018\DevelopmentServices\Zoning\Z2017125 HL\1244 Rigsby ave.mxd
 Map Last Edited: 1/9/2018
 PDF Filename: 17030208.pdf

1244 RIGSBY AVE.



Zoning Case Notification Plan
Case Z2017125 HL

Data Source: City of San Antonio Enterprise GIS, Bear Metro 911, Bear Appraisal District
 This document is a planning tool and does not constitute a final decision. The City of San Antonio reserves the right to amend or modify any information shown on this map at any time without notice. The City of San Antonio is not responsible for any errors or omissions on this map. The City of San Antonio is not responsible for any damages, including consequential damages, arising from the use of this information. The City of San Antonio is not responsible for any damages, including consequential damages, arising from the use of this information. The City of San Antonio is not responsible for any damages, including consequential damages, arising from the use of this information.

Map file location: W:\GIS\ADpts\AndOffices_FY2015_2018\DevelopmentServices\Zoning\Z2017125 HL\1332 S New Braunfels Ave.mxd
 Map Last Edited: 1/9/2018
 PDF Filename: 17030208.pdf

Legend

- Subject Properties (0.2716 Ac.) ■
- 200' Notification Area - - - -
- Current Zoning **TEXT**
- Requested Zoning Change **(TEXT)**
- 100-Year DFIRM Floodplain



1332 S. NEW BRAUNFELS AVE.



Zoning Case Notification Plan
Case Z2017125 HL

Legend

- Subject Properties (0.0894 Ac.)
- 200' Notification Area
- Current Zoning **TEXT**
- Requested Zoning Change **(TEXT)**
- 100-Year DFIRM Floodplain



Data Source: City of San Antonio Enterprise GIS, Bexar Metro 911, Bexar Appraisal District
 This document is a planning tool and does not constitute a final decision. It is subject to change without notice. The City of San Antonio is not responsible for any errors or omissions in this document. The City of San Antonio is not responsible for any damages, including consequential damages, arising from the use of this document. The City of San Antonio is not responsible for any damages, including consequential damages, arising from the use of this document. The City of San Antonio is not responsible for any damages, including consequential damages, arising from the use of this document.
 Map file location: W:\GIS\ADptsAndOffices_FY2015_2018\DevelopmentServices\Zoning\Z2017125 HL\1502 E Commerce St.mxd
 Map Last Edited: 1/9/2018
 PDF Filename: 17030208.pdf

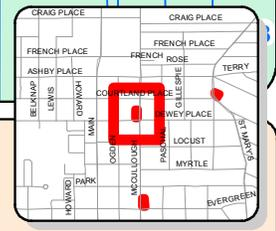
1502 E. COMMERCE ST.



Zoning Case Notification Plan
Case Z2017125 HL

Legend

- Subject Properties ——— 0.2116 Ac.)
- 200' Notification Area - - - - -
- Current Zoning TEXT
- Requested Zoning Change (TEXT)
- 100-Year DFIRM Floodplain // // //



Data Source: City of San Antonio Enterprise GIS, Bexar Metro 911, Bexar Appraisal District
 This document is intended to provide information only and does not constitute a contract. The City of San Antonio is not responsible for any errors or omissions in this document. The City of San Antonio is not responsible for any actions taken based on this document. The City of San Antonio is not responsible for any actions taken based on this document. The City of San Antonio is not responsible for any actions taken based on this document.
 Map file location: W:\GIS\ADPs\AndOffices_FY2015_2018\DevelopmentServices\Zoning\Z2017125 HL\1903 McCullough Ave.mxd
 Map Last Edited: 1/9/2018
 PDF Filename: 17030208.pdf

1903 MCCULLOUGH AVE

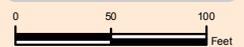




Zoning Case Notification Plan
Case Z2017125 HL

Legend

- Subject Properties (Red solid line) (.226 Ac.)
- 200' Notification Area (Red dashed line)
- Current Zoning (TEXT)
- Requested Zoning Change (TEXT)
- 100-Year DFIRM Floodplain (Hatched pattern)



Data Source: City of San Antonio Enterprise GIS, Bexar Metro 911, Bexar Appraisal District

This map is for informational purposes only. It is not intended to be used as a legal document. The City of San Antonio is not responsible for any errors or omissions on this map. The City of San Antonio is not responsible for any damages, including consequential damages, arising from the use of this map. The City of San Antonio is not responsible for any damages, including consequential damages, arising from the use of this map.

Map location: W:\GIS\Development\GIS\Zoning\Z2017125 HL\2318 Fredericksburg Rd.mxd

Map Last Edited: 1/9/2018

PDF Filename:

2318 FREDERICKSBURG

City of San Antonio
 Information Technology Services Department
 GIS Public Services Division
 River View Towers
 115 S. Bledsoe St., 5th Floor
 San Antonio, TX 78205





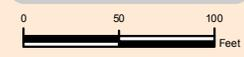
Zoning Case Notification Plan
Case Z2017125 HL

Data Source: City of San Antonio Enterprise GIS, Bexar Metro 911, Bexar Appraisal District
 This document is a public information product prepared by the City of San Antonio. It is provided for informational purposes only and does not constitute an offer of insurance or any other financial product. It is not intended to be used as a basis for any insurance or other financial product. The City of San Antonio is not responsible for any errors or omissions in this document. For more information, please contact the City of San Antonio at (210) 204-3000.

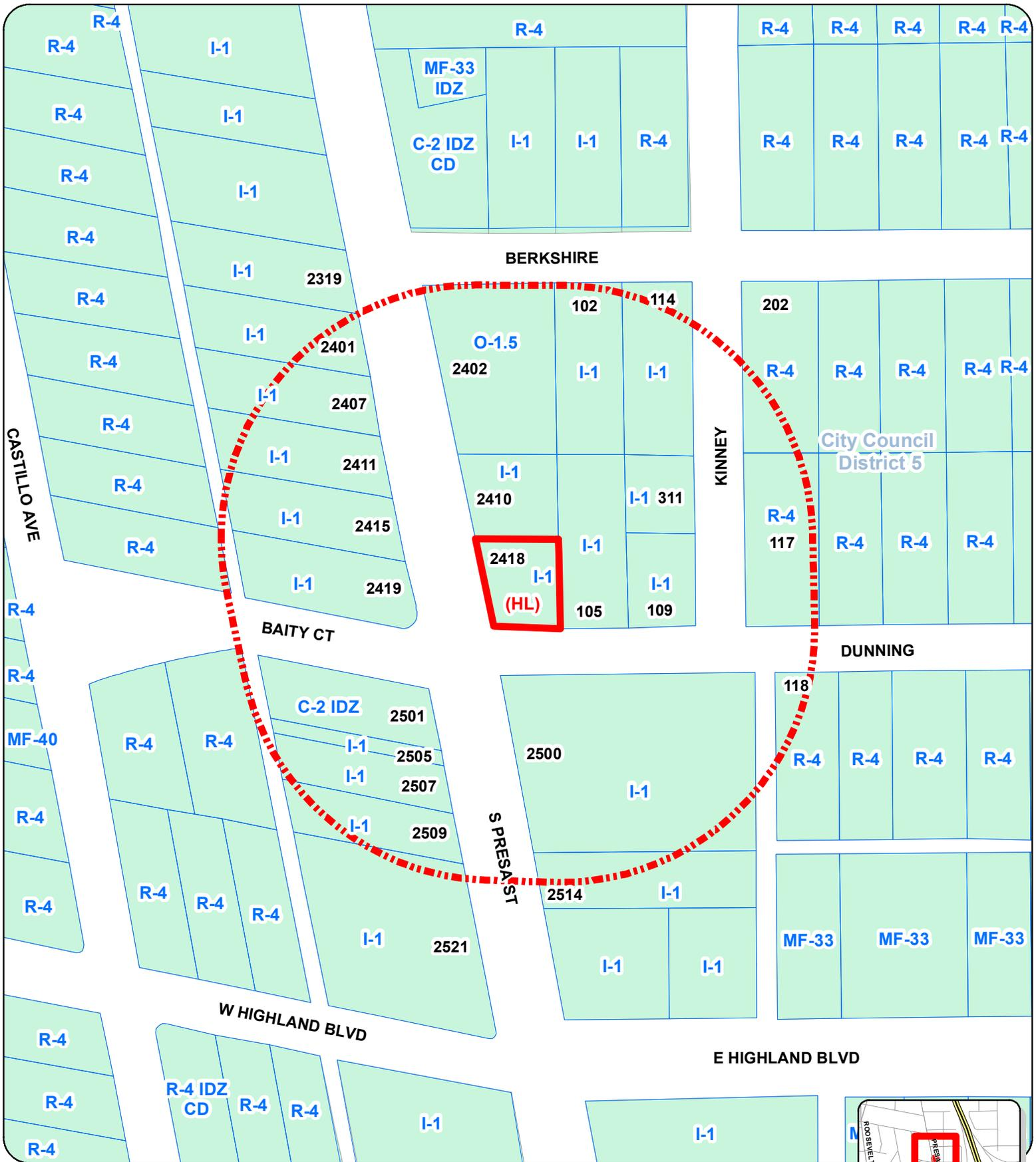
Map file location: W:\GIS\ADpts\AndOffices_FY2015_2018\DevelopmentServices\Zoning\Z2017125 HL\2334 N St Mary St.mxd
 Map Last Edited: 1/9/2018
 PDF Filename: 17030208.pdf

Legend

- Subject Properties (Red solid line) (.1277 Ac.)
- 200' Notification Area (Red dashed line)
- Current Zoning (Blue text)
- Requested Zoning Change (Red text)
- 100-Year DFIRM Floodplain (Blue hatched area)



2334 N SAINT MARYS ST

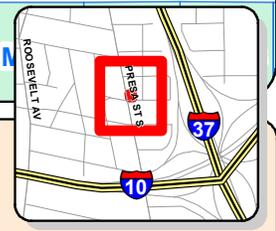


Zoning Case Notification Plan
Case Z2017125 HL

Data Source: City of San Antonio Enterprise GIS, Bexar Metro 911, Bexar Appraisal District
 *This document is intended for informational purposes only. The City of San Antonio is not responsible for the accuracy of any data or information provided herein. The City of San Antonio is not responsible for the accuracy of any data or information provided herein. The City of San Antonio is not responsible for the accuracy of any data or information provided herein.
 Map file location: W:\GIS\Dep'ts\GIS\Projects_FY2015_2018\DevelopmentServices\Zoning\Z2017125 HL\2418 S Presa St.mxd
 Map Last Edited: 1/9/2018
 PDF Filename:

Legend

- Subject Properties (0.937 Ac.) ———
- 200' Notification Area - - - - -
- Current Zoning **TEXT**
- Requested Zoning Change **(TEXT)**
- 100-Year DFIRM Floodplain



2418 S. PRESA ST.



Zoning Case Notification Plan
Case Z2017125 HL

Data Source: City of San Antonio Enterprise GIS, Bexar Metro 911, Bexar Appraisal District

This map is for informational purposes only. It is not intended to be used as a legal document. The City of San Antonio is not responsible for any errors or omissions in this map. The City of San Antonio is not responsible for any damages, including but not limited to, property damage, personal injury, or financial loss, resulting from the use of this map. The City of San Antonio is not responsible for any damages, including but not limited to, property damage, personal injury, or financial loss, resulting from the use of this map.

Map file location: W:\GIS\GISApps\GIS\GISApps\FY2015_2018\DevelopmentServices\Zoning\Z2017125 HL\3920 S Presa St.mxd
 Map Last Edited: 1/9/2018
 PDF Filename: 17030208.pdf

Legend

- Subject Properties (Red outline) (.215 Ac.)
- 200' Notification Area (Red dashed line)
- Current Zoning (Blue text)
- Requested Zoning Change (Red text)
- 100-Year DFIRM Floodplain (Blue hatched area)



3920 S PRESA ST.



Zoning Case Notification Plan
Case Z2017125 HL

- Legend**
- Subject Properties (Red outline) (.601 Ac.)
 - 200' Notification Area (Red dashed line)
 - Current Zoning (Blue text)
 - Requested Zoning Change (Red text)
 - 100-Year DFIRM Floodplain (Blue hatched area)



Data Source: City of San Antonio Enterprise GIS, Bejar Metro 911, Bejar Appraisal District
 This document is a preliminary map and does not constitute an official zoning ordinance. It is for informational purposes only. The City of San Antonio is not responsible for any errors or omissions. The City of San Antonio is not responsible for any damages, including consequential damages, arising from the use of this map. The City of San Antonio is not responsible for any damages, including consequential damages, arising from the use of this map. The City of San Antonio is not responsible for any damages, including consequential damages, arising from the use of this map.

5314 S. FLORES ST.





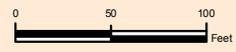
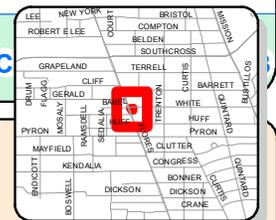
Zoning Case Notification Plan
Case Z2017125 HL

Data Source: City of San Antonio Enterprise GIS, Bejar Metro 911, Bejar Appraisal District
 This document is a preliminary map and does not constitute an official zoning ordinance. It is for informational purposes only. The City of San Antonio is not responsible for any errors or omissions. The City of San Antonio is not responsible for any damages or liabilities arising from the use of this information. The City of San Antonio is not responsible for any damages or liabilities arising from the use of this information.

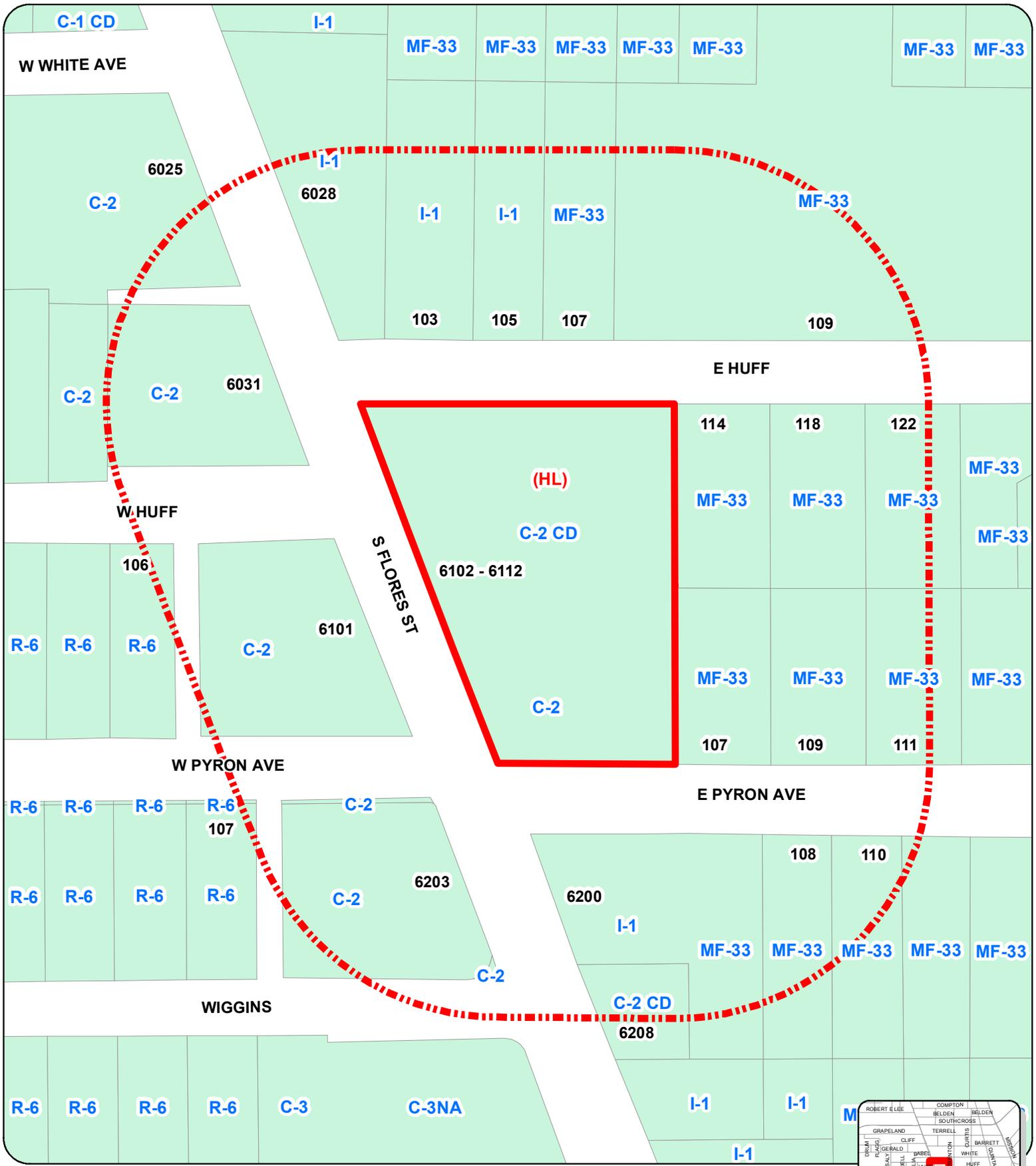
Map file location: W:\GIS\Adpts\GIS\GIS_FY2015_2018\DevelopmentServices\Zoning\Z2017125 HL\6010 S Flores St.mxd
 Map Last Edited: 1/9/2018
 PDF Filename: 17030208.pdf

Legend

- Subject Properties (.1375 Ac.)
- 200' Notification Area
- Current Zoning **TEXT**
- Requested Zoning Change **(TEXT)**
- 100-Year DFIRM Floodplain



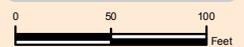
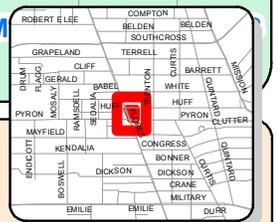
6010 S. FLORES ST.



Zoning Case Notification Plan
Case Z2017125 HL

Legend

- Subject Properties (1.2579 Ac.)
- 200' Notification Area
- Current Zoning **TEXT**
- Requested Zoning Change **(TEXT)**
- 100-Year DFIRM Floodplain



6102 - 6112 S. FLORES ST.

Data Source: City of San Antonio Enterprise GIS, Bexar Metro 911, Bexar Appraisal District
 This document is a preliminary map and is not intended to be used for any other purpose. It is not a warranty of any kind. The City of San Antonio is not responsible for any errors or omissions. The City of San Antonio is not responsible for any damages, including consequential damages, arising from the use of this map. The City of San Antonio is not responsible for any damages, including consequential damages, arising from the use of this map. The City of San Antonio is not responsible for any damages, including consequential damages, arising from the use of this map.