	Comprehensive Master Plan Amendment 14050
Item No. [Number]	Heritage South Sector Plan

THIS IS A PROPOSED DRAFT AND WILL BE REPLACED BY THE FINAL, SIGNED ORDINANCE OR RESOLUTION ADOPTED BY THE CITY COUNCIL.

AN ORDINANCE

AMENDING THE LAND USE PLAN CONTAINED IN THE HERITAGE SOUTH SECTOR PLAN, A COMPONENT OF THE COMPREHENSIVE MASTER PLAN OF THE CITY, BY CHANGING THE USE OF APPROXIMATELY 1,580 ACRES OF LAND LOCATED EAST OF IH-35, SOUTH OF LOOP 410, WEST OF IH-37, NORTH OF LOOP 1604, AND PORTIONS OF THE 4200, 4300, AND 4400 BLOCKS OF SOUTH FLORES ROAD FROM SUBURBAN TIER, COUNTRY TIER, AGRIBUSINESS/RIMSE TIER, CIVIC CENTER, AND REGIONAL CENTER TO SUBURBAN TIER, SPECIALIZED CENTER, MIXED USE CENTER, GENERAL URBAN TIER, AND AGRIBUSINESS/RIMSE TIER.

* * * * *

WHEREAS, the Heritage South Sector Plan was adopted on September 16, 2010 by City Council as a component of the City's Comprehensive Master Plan adopted May 29, 1997; and

WHEREAS, the Unified Development Code requires consistency between zoning and the Comprehensive Master Plan and Section 213.003 of the Texas Local Government Code allows amendment of the Comprehensive Master Plan following a public hearing and review by the Planning Commission; and

WHEREAS, a public hearing was held on May 28, 2014 by the Planning Commission allowing all interested citizens to be heard; and

WHEREAS, the San Antonio City Council has considered the effect of this amendment to the Comprehensive Master Plan of the City and has determined that it conforms to the approval criteria set forth in the Unified Development Code §35-420, Comprehensive, Neighborhood, Community, and Perimeter Plans; NOW THEREFORE;

BE IT ORDAINED BY THE CITY COUNCIL OF THE CITY OF SAN ANTONIO:

SECTION 1. The Heritage South Sector Plan, a component of the Comprehensive Master Plan of the City, is hereby amended by changing the use of approximately 1,580 acres of land located east of IH-35, south of Loop 410, west of IH-37, north of Loop 1604, and portions of the 4200, 4300, and 4400 blocks of South Flores Road from Suburban Tier, Country Tier, Agribusiness/RIMSE Tier, Civic Center, and Regional Center to Suburban Tier, Specialized Center, Mixed Use Center, General Urban Tier, and Agribusiness/RIMSE Tier. All portions of land mentioned are depicted in Attachment "I" attached hereto and incorporated herein for all purposes.

SECTION 2. This ordinance shall take effect August 17, 2014.

PASSED AND APPROVED on this 7th day of August 2014.

T. ST PST 1 1	Comprehensive Master Plan Amendment 14050 Heritage South Sector Plan

M A Y O R Julián Castro

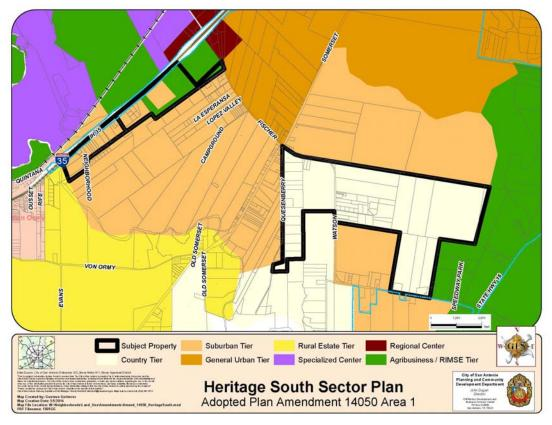
ATTEST:	APPROVED AS TO FORM:
Leticia M. Vacek, City Clerk	Robert F. Greenblum, City Attorney

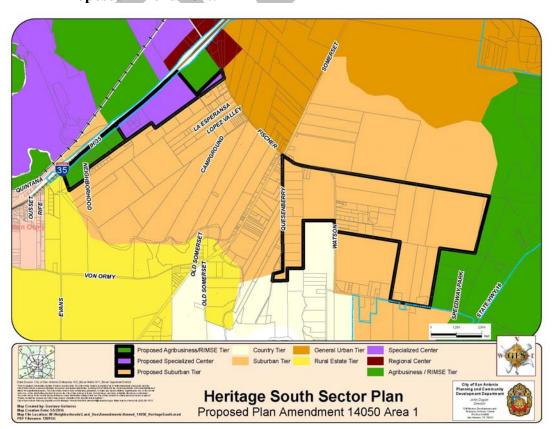


NJH: [Date]	
Item No.	[Number]

Attachment I

Future Land Use Plan as adopted:

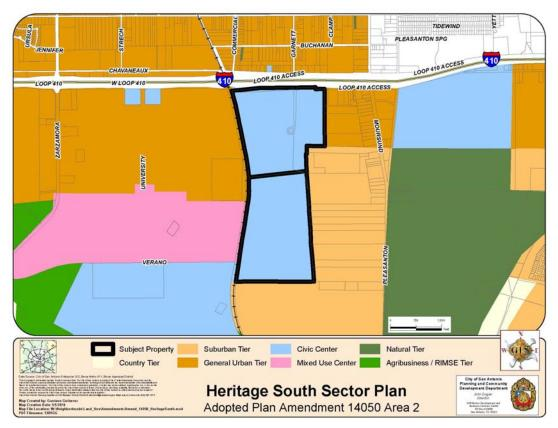




NJH: [Date]	
Item No.	[Number]

Attachment I

Future Land Use Plan as adopted:



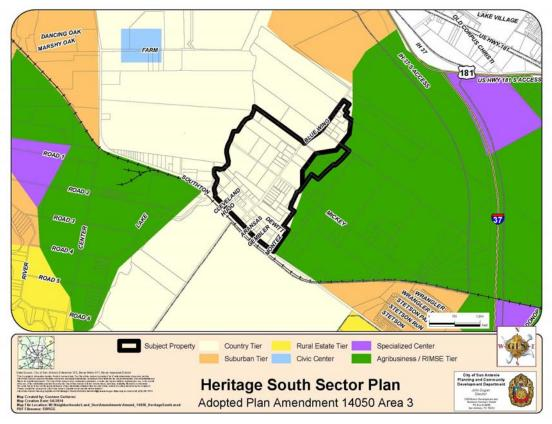


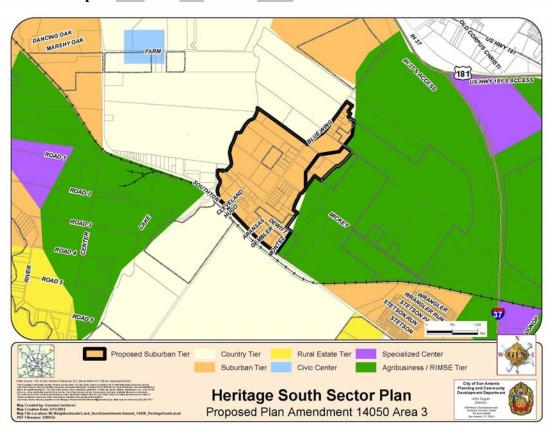
NJH: [Date]	
Item No. [Number]	

4

Attachment I

Future Land Use Plan as adopted:

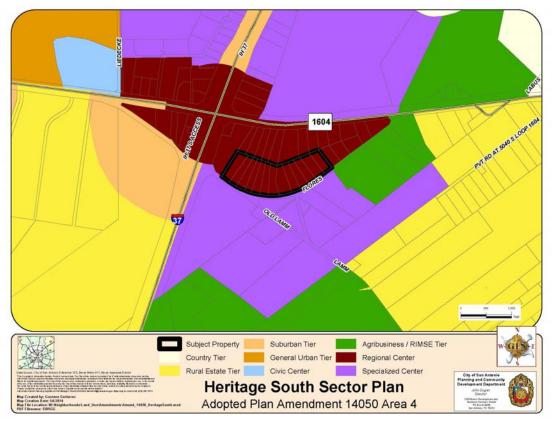


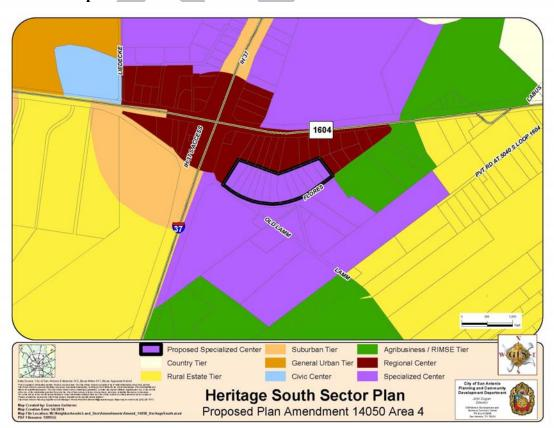


NJH: [Date]	
Item No. [Number]	

Attachment I

Future Land Use Plan as adopted:





NJH: [Date]	
Item No. [Number]	

Attachment I

Future Land Use Plan as adopted:

