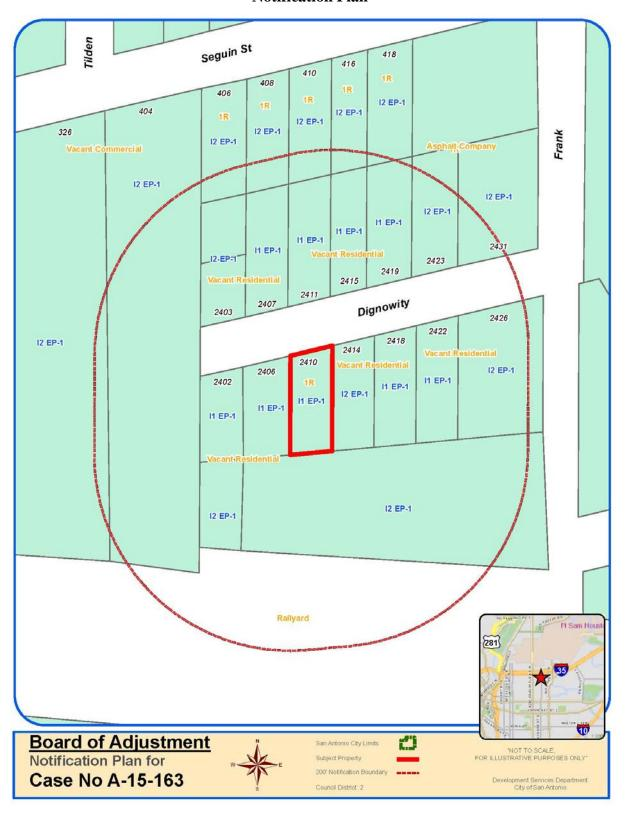
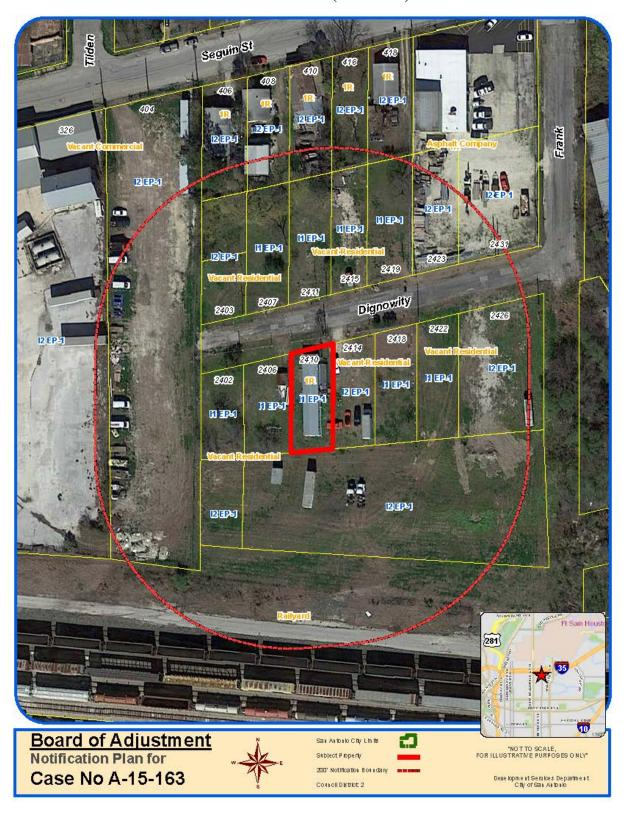
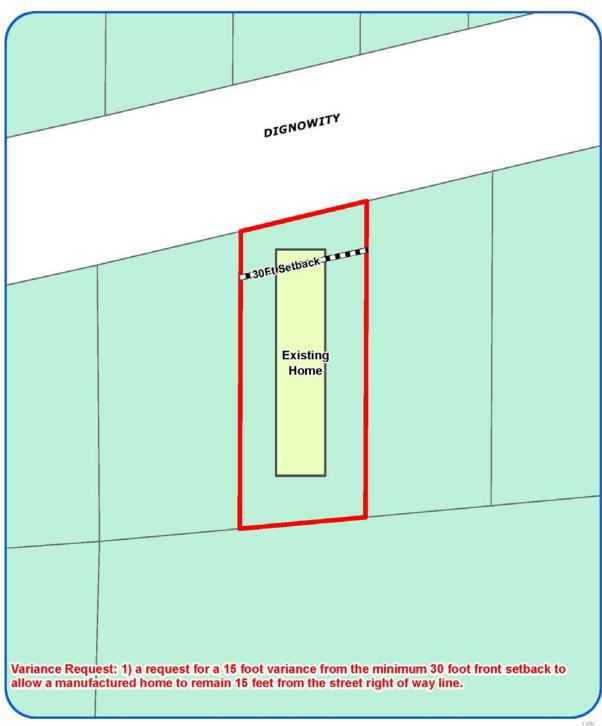
#### Attachment 1 Notification Plan



### Attachment 1 Notification Plan (continued)



#### Attachment 2 Plot Plan



Board of Adjustment Plot Plan for

Case No A-15-163



2410 Dignowity

Development Services Department City of San Antonio

## Attachment 2 Plot Plan (continued)



Board of Adjustment
Plot Plan for
Case No A-15-163



2410 Dignowity

Deue lopme at Seru loes Departme a t City of Sala Alato a lo

# Attachment 3 Applicant's Site Plan

FOR

BLDG PERMITS Address 2410 Dignowity AUE Lot \_3 Block \_7 NCB /200 REAR 150 145 140 135 130 LOT: 3 BLK: 7 NCB: 1200 ADDRESS: 2410 Dignowity, 78208 Lot Square Footage: 4620 sq ft Building: 1152 Sq ft Deck: 240 sq ft 125 120 16×72 80 Building 106' 65 60 Deck 55 50 45 40 35 30 25 20 15 10 10 15 20 25 30 35 40 45 50 55 60 65 70 75 80 85 90 95 100 105 110 115 120 125 130 135 140

9/11/2015 Date

A-15-163-8


Jel H.A. C. Signature of Applicant

Attachment 4 – Photos Subject property









**Dead End Street** 



Across the street