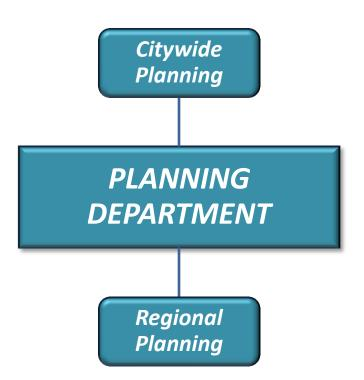


PLANNING DEPARTMENT

Presented by: Bridgett White, AICP

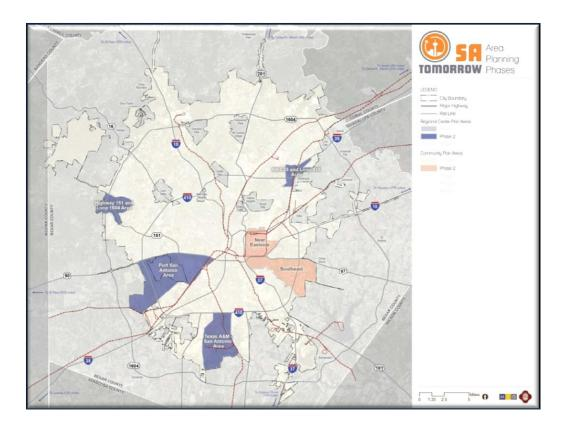
Date: August 21, 2018

Department Overview




Mission Statement The Planning Department works collaboratively to guide growth and development, protect our history and resources, and promote an equitable and sustainable city accessible to all San Antonians.

SA Tomorrow Implementation



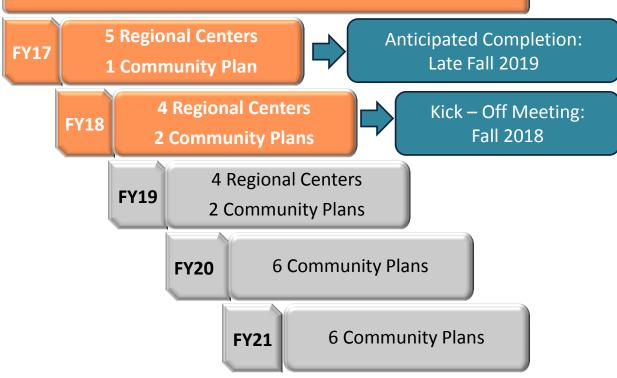


Outreach & Engagement Collaboration



SA Tomorrow Implementation

Work Plan



Each year six Sub-Area Plans initiated resulting in completion of 30 Sub-Area Plans and <u>one consistent</u> <u>citywide land use map.</u>

Equity Impact Assessment

Land Use Planning Why Statement

Proactive and effective land use planning that promotes access to options that increase the quality of life for all residents in San Antonio, with an emphasis on promoting a wider range of housing options for those who have few.

Outcomes

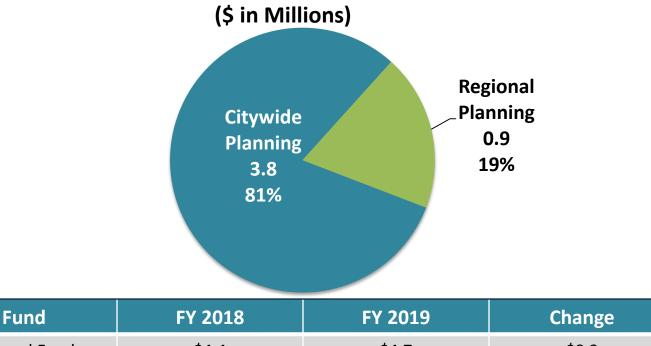
Short-term Outcomes

- 1. Planning Department knows the concerns, issues, and needs in different Sub-Areas in regards to housing and land use planning.
- 2. Historically under-represented areas develop a deeper understanding of SA Tomorrow.
- 3. Residents and City officials understand how effective housing and land use planning fulfills the shared community vision.

Long-term Outcomes

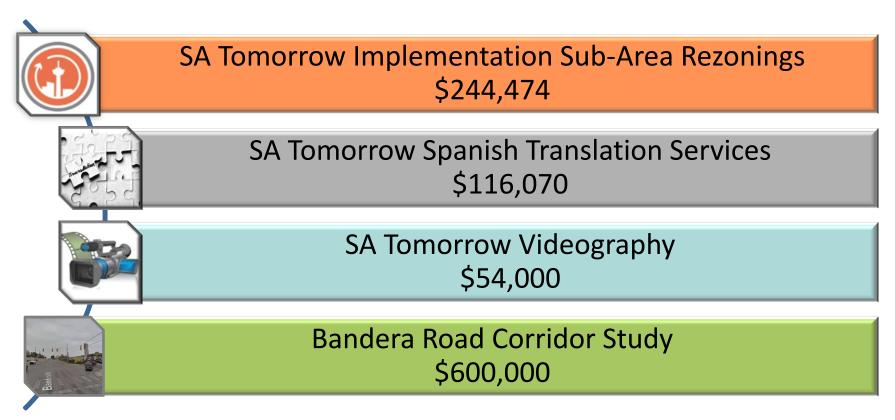
- 1. Residents live in a stable, healthy environment with a high quality of life, close to the opportunities and amenities that are important to them.
- 2. Under-served residents have an enhanced opportunity to access all City services, to include the City's planning services and programs to help us in our work.

FY 2019 Proposed Budget: \$4.7 Million



Fund	FT 2018	FT 2019	Change
General Fund	\$4.4	\$4.7	\$0.3
TOTAL	\$4.4	\$4.7	\$0.3
Positions	20	23	3

Department Enhancements



Sub-Area Rezonings



\$244,474 & 3 Positions

Initiate rezoning of properties within adopted Sub-Area planning areas to align zoning with recommended land uses

Spanish Translation Services



\$116,070

Translate Phase 1 SA Tomorrow Comprehensive Sub-Area Plans into Spanish

Videography





\$54,000

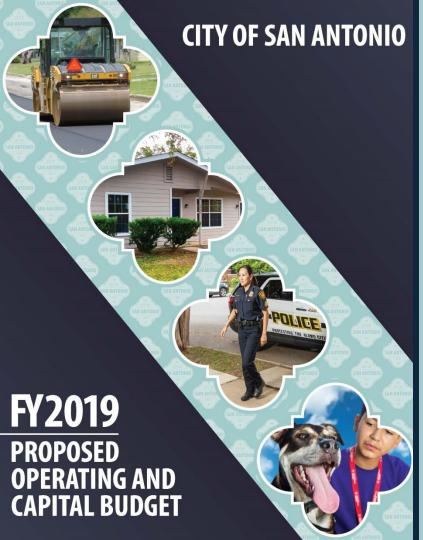
Record at least 60 Phase 2 Sub-Area Planning Team meetings to be posted online for public viewing

Bandera Road Corridor Study



\$600,000

Corridor study of approximately 6.5 linear miles to include area within ½ mile around Bandera Road, from Loop 410 to Loop 1604



PLANNING DEPARTMENT

Presented by: Bridgett White, AICP

Date: August 21, 2018