



#### **Comprehensive Plan Committee**

SA Tomorrow Implementation-Brooks Area Regional Center Plan

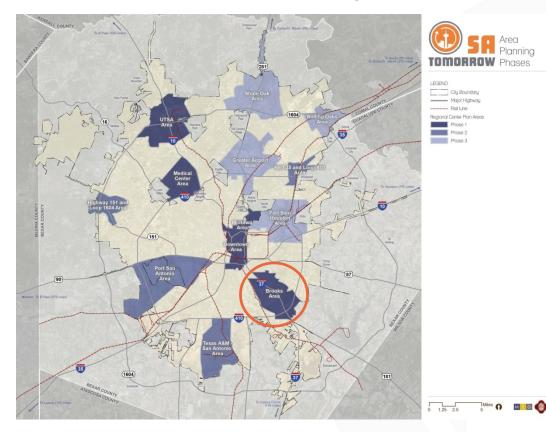
> Bridgett White, AICP Director, Planning Department



#### February 20, 2019

Auxiliary Marketing Services Bowtie Cambridge Systematics, Inc. Economic & Planning Systems, Inc. osaic Planning and Development Services Ximenes & Associates

#### SA Tomorrow Comprehensive Plan



- Regional Centers
  - Key building block of San Antonio's future
  - 13 identified in the Comprehensive Plan
  - Major Employment Centers
  - 15,000 jobs

## **Brooks Area Regional Center**



#### The Brooks Area



## Outreach and Engagement (page 2)

- 9 Planning Team Meetings
- 4 Community Meetings
- 109 Community Events and Gatherings
  - Intercept events
  - Neighborhood Association meetings
  - Brooks Development Authority meetings
  - Other Agency and City Department meetings
- Social Media






#### brooks.sacompplan.com

#### Vision and Goals (pages 10 - 11)

- Beloagent, Boncking & Bayimod Center is a friendly, engaged, and educated family. The Brooks Area is strong Attachment, Access together not only in times of crisis, but c Authenticity & Accountability
- Its evolution will be a leading example of hour and environmentally-responsible practices p Responsibility
   Southside, no longer born of necessity but a c pride impretientep & of labourationer & nce, Collective Resimetter, will have phen
- · Prinzi Bizoo Rankea Republication culti CDC OFFICES NEW HOTELS esperiesersvartibageds Grimemove both de long-term quality-of-lif



# Plan Framework (pages 12 - 47)

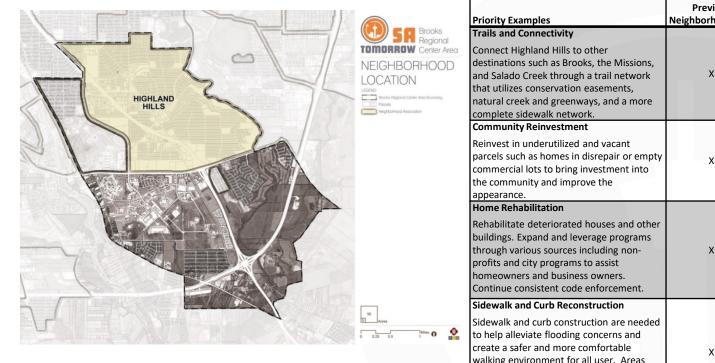
- Land Use
- Focus Areas
- Mobility
- Amenities and Infrastructure
- Catalytic Projects
- Housing
- Economic Development



# LEGEND LEGEND Brocks Regional Center Area Boundary City Boundary Roak or Open Space Stream, Creek or River Body of Water Area in 160-year Roadplain Greenway Connection Desired Protection Zane Focus Area Other Mixed-Use Conidor MOBULTY FRANEWORK\*\* Priority Tantel Roue Catevay Opportunity Areames Ano REFASTRUCTURE FRAMEWORK\*\*\* Community Amenity Opportunities Cateving, Preservation and Character Area I for to the Kooling Framework for more information. \*\* Refer



#### Neighborhood Profiles & Priorities (page 48 - 64)

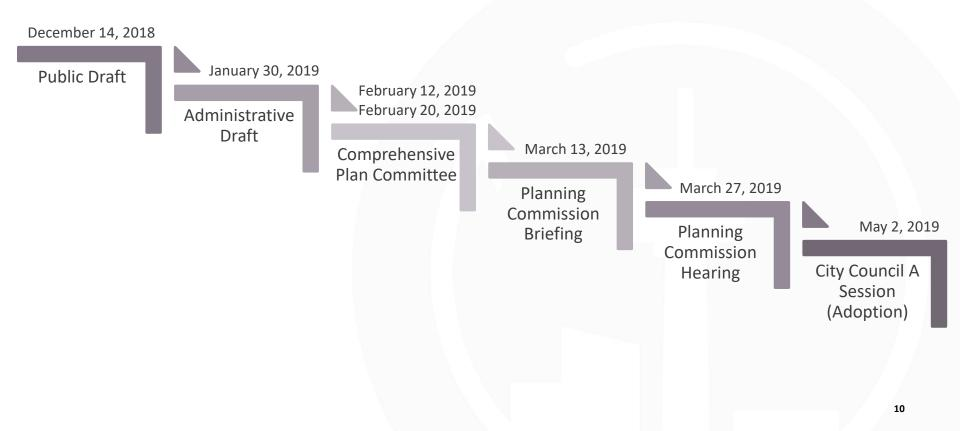


Priority Examples	Priority from Previous Neighborhood Plan	Aligns with Sub- Area Plan Recommendation	Shared with other Brooks Area Neighborhoods
Trails and Connectivity Connect Highland Hills to other destinations such as Brooks, the Missions, and Salado Creek through a trail network that utilizes conservation easements, natural creek and greenways, and a more complete sidewalk network.	x	X	
<b>Community Reinvestment</b> Reinvest in underutilized and vacant parcels such as homes in disrepair or empty commercial lots to bring investment into the community and improve the appearance.	x	х	
Home Rehabilitation Rehabilitate deteriorated houses and other buildings. Expand and leverage programs through various sources including non- profits and city programs to assist homeowners and business owners. Continue consistent code enforcement.	x	x	х
Sidewalk and Curb Reconstruction Sidewalk and curb construction are needed to help alleviate flooding concerns and create a safer and more comfortable walking environment for all user. Areas near schools, parks, libraries, community facilities, and churches should be prioritized.	х	х	X 8

## Implementation (pages 65 - 78)

Recommendation and Strategy Examples		Strategy Type				
		Regulatory and Policy	Partnerships	Investments		
Land Use	Evaluate, and update as needed, zoning and development regulations that impede implementation of Brooks Area					
Recommendation # 3	Regional	Center Plan land uses and desired urban form.				
Strategy 3.2	Revise the Transit-Oriented Development (TOD) Special District in accordance with the recommendations made in Chapter 4 of the SA Corridors Transit-Supportive Land Use Framework to incentivize use of the district in support of denser, compact walkable areas around VIA transit stations	Х				
Focus Area	Balance development and investment in Focus Areas with protection and enhancements of open spaces, including parks,					
Recommendation #4	natural resources and other sensitive areas.					
Strategy 4.1	Enhance and expand public parks and open spaces, targeting underserved areas within the Brooks Area.	Х		Х		
Catalytic Projects Recommendation #2	Develop a corridor revitalization plan for Goliad Road between Fair Avenue and SE Military Drive.					
Strategy 2.1	Identify priorities for the revitalization plan. (Shape scope with stakeholder input; Consult on NEC lessons learned; and Identify "quick wins")	Х	х			

## **Adoption Process**



#### Staff Recommendation

Staff recommends that the Comprehensive Plan Committee forward the Brooks Area Regional Center Plan to the Planning Commission for formal consideration.



SA TOMORROW SUB-AREA PLANNING: BROOKS AREA REGIONAL CENTER PLAN

THIS IS A PROPOSED DRAFT SUBJECT TO COMMUNITY INPUT, LEGAL AND ADMINISTRATIVE REVIEW AND WILL BE REPLACED BY THE FINAL PLAN ADOPTED BY THE CITY COUNCIL.

Administrative Draft: January 30, 2019







#### **Comprehensive Plan Committee**

SA Tomorrow Implementation-Brooks Area Regional Center Plan

> Bridgett White, AICP Director, Planning Department



#### February 20, 2019

Auxiliary Marketing Services Bowtie Cambridge Systematics, Inc. Economic & Planning Systems, Inc. saic Planning and Development Services Ximenes & Associates