SITE & BUILDING DATA		
LOCATION:	1714, 1720, 1722 S ST MARYS / 141, 143 JACOBS SAN ANTONIO, TEXAS 78210	I, SUBMITTED FOR THE ALL APPLICABLE PRO
LOTS: LEGAL DESCRIPTION:	5 (1714 S ST MARYS) NCB 2979 BLK 0 LOT 10 (1720 S ST MARYS) NCB 2979 BLK 0 LOT 10 (1722 S ST MARYS) NCB 2979 BLK 0 LOT 21 (141 JACOBS) NCB 2979 BLK 0 LOT 9 (143 JACOBS) NCB 2979 BLK 0 LOT 20	ADDITIONALLY, I UNDI CONJUNCTION WITH A ANY/ALL CITY ADOPTE PERMITS.
CITY COUNCIL DISTRICT: FUTURE LAND USE: PLAN NAME: PROPOSED USE:	1 HIGH DENSITY MIXED USE LAVACA MIXED USE / COMMERCIAL / MULTIFAMILY (41 UNITS)(82 UNITS/ACRE)	
ZONING INFORMATION		
CURRENT ZONING:	(1417 S ST MARYS, 1720 S ST MARYS) HS NCD-1 C3NA RIO-4 AHOD (1722 S ST MARYS) NCD-1 C3NA RIO-4 AHOD (141 JACOBS) NCD-1 RM4 AHOD (143 JACOBS) NCD-1 IDZ AHOD	
PROPOSED ZONING:	IDZ-3 HIGH DENSITY W/ USES PERMITTED ON C2, MULTI-FAMILY, BAR, AND HOTEL	5' Minimum Setback
	NEW 2 STORY BUILDING (APPROX. 25') 1ST FLOOR : COMMERCIAL / RESIDENTIAL UP TO 8 RESIDENTIAL UNITS 5' Minimum Setback	
	EXISTING 2 STORY BUILDING (APPROX. 28') 1ST FLOOR : COMMERCIAL / RESIDENTIAL UP TO 13 RESIDENTIAL UNITS 5' Minimum Setback	
	1ST FLOOR : COMMERCIAL / RESIDENTIAL UP TO 13 RESIDENTIAL UNITS UP	tback

1 Level 1 1/16" = 1'-0"

NG STATEMENT

5' Minimum Setback

X

Units, C-2, and Hotel Uses (all overlays remain the same)

_____, THE PROPERTY OWNER, ACKNOWLEDGE THAT THIS SITE PLAN ED FOR THE PURPOSE OF REZONING THIS PROPERTY IS IN ACCORDANCE WITH CABLE PROVISIONS OF THE UNIFIED DEVELOPMENT CODE. NALLY, I UNDERSTAND THAT CITY COUNCIL APPROVAL OF A SITE PLAN IN CTION WITH A REZONING CASE DOES NOT RELIEVE ME FROM ADHERENCE TO CITY ADOPTED CODES AT THE TIME OF PLAN SUBMITTAL FOR BUILDING

SITE SUMMARY

30 PARKING SPACES AVAILABLE POTENTIAL 1ST FLOOR COMMERICIAL SPACE UP TO 39 TOTAL RESIDENTIAL UNITS

Z2019-10700187 Zoning Change From C-3 NA, RM-4, NCD-1, HS, RIO-4 AHOD to IDZ-3 with 39 Mult-Family

.5013 Acres

SITE PLAN



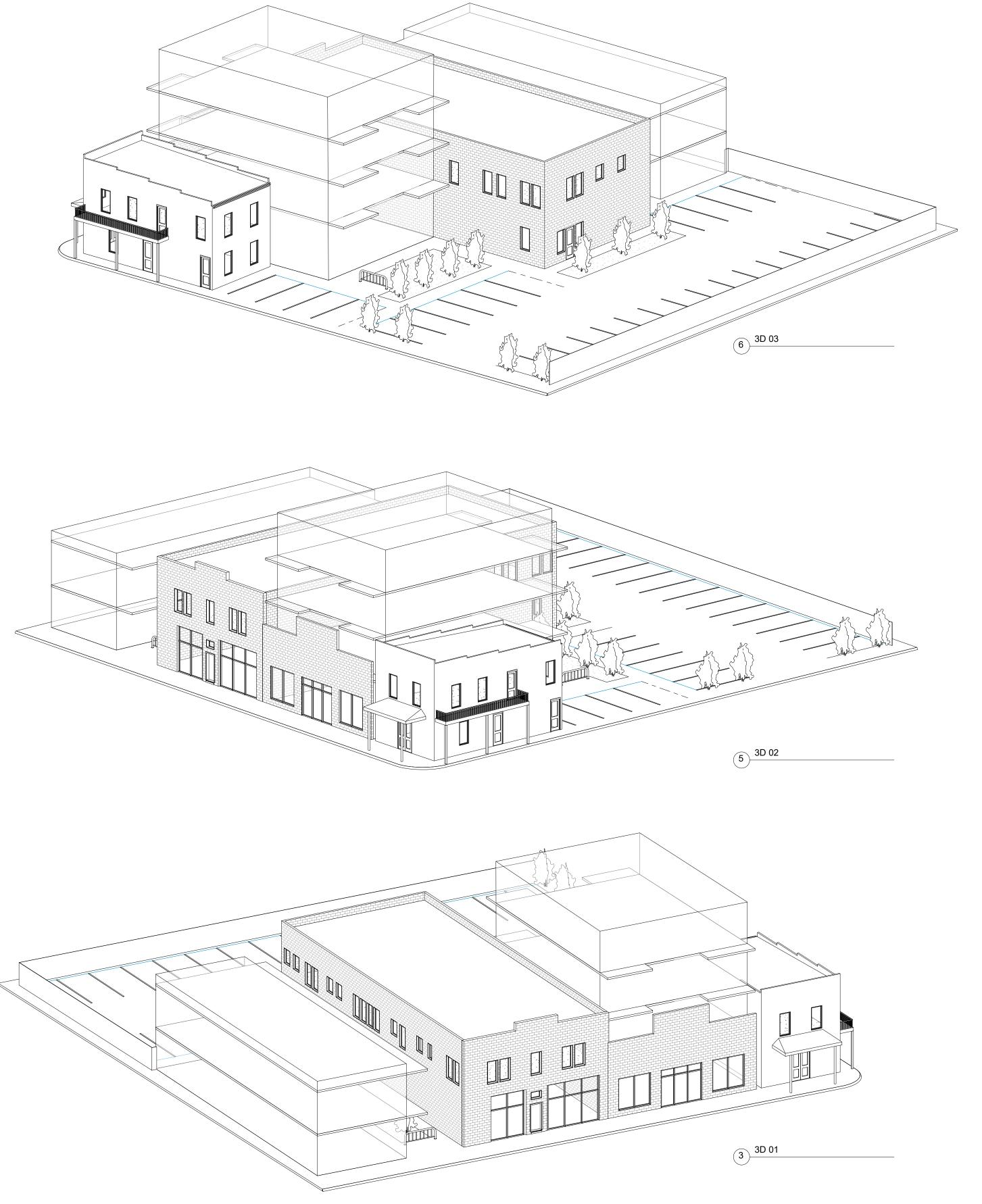
HARRIS BAY

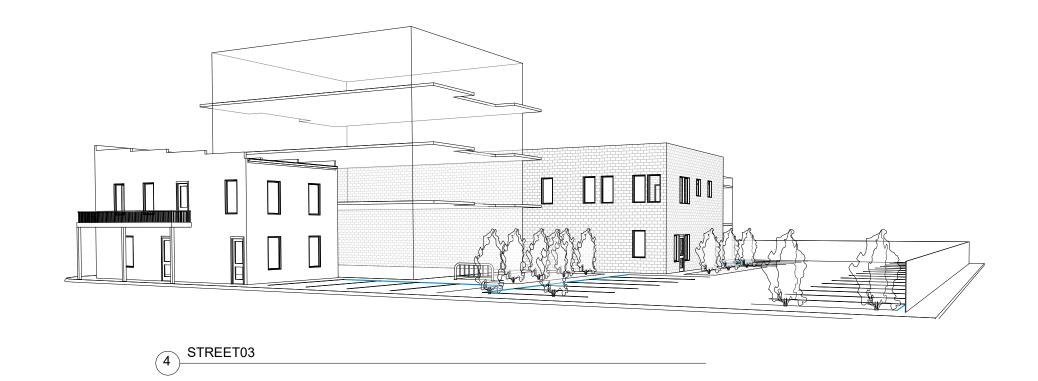


ADDRESS: 1714 S ST MARYS

DWG INFO **PROJECT:** 20191714

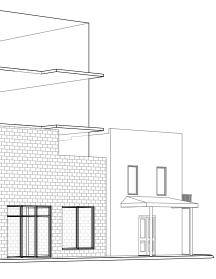
ISSUE DATE: 08/29/2019







1 STREET 01



3D VIEWS





1714 S ST MARYS

DWG INFO **PROJECT:** 20191714

CLIENT

HARRIS BAY

ISSUE DATE: 08/29/2019