ORDINANCE 2020 - 01 - 30 - 0073

AUTHORIZING THE CITY OF SAN ANTONIO'S EXECUTION OF A 30-YEAR DEVELOPMENT AGREEMENT BETWEEN THE CITY AND RANDAL C. STOLTE, SUSAN STOLTE, LINDA R. STOLTE, STEPHANIE S. STOLTE, HUGO C. STOLTE, III, OWNERS OF APPROXIMATELY 238.215 ACRES OF LAND, GENERALLY LOCATED WEST OF TALLEY ROAD AND SOUTH OF ELM FORREST ROAD IN THE EXTRATERRITORIAL JURISDICTION ("ETJ") OF THE CITY SAN ANTONIO, BEXAR COUNTY, TEXAS.

* * * * *

WHEREAS, Randal C. Stolte, Susan Stolte, Linda R. Stolte, Stephanie S. Stolte, Hugo C. Stolte, III (Owners) own approximately 238.215 acres of land, generally located west of Talley Road and south of Elm Forrest Road in the extraterritorial jurisdiction (ETJ) of the City San Antonio, Bexar County, Texas, more particularly described and depicted in Exhibits "A" and "B" enclosed in Attachment "A", which is attached hereto and incorporated herein for all purposes; and

WHEREAS, on October 11, 2019, F Randal C. Stolte, Susan Stolte, Linda R. Stolte, Stephanie S. Stolte, Hugo C. Stolte, III (Owners) and Forestar (USA) Real Estate Group, Inc., (Developer), petitioned Bexar County (County) to create a Public Improvement District ("PID") to later be named the Stolte Ranch Special Improvement District pursuant to Chapter 382 of the Texas Local Government Code, a copy of said petition being attached hereto as Attachment "A", and requested the City's consent to the County's creation of the PID and the County's delegation of certain powers and duties with respect thereto, which the City provided by Resolution on January 30, 20120; and

WHEREAS, in order to protect the City of San Antonio (City)'s infrastructural interests in the ETJ, the City Council found that it was prudent to condition the City's consent to the creation of the PID on the Owners' execution of a development agreement containing mutually agreeable terms relating to the development of the property, voluntary annexation at the end of the term of the development agreement and the services to be provided to the area by the City in the event of annexation by the City, pursuant to Chapters 43 and 212 of the Texas Local Government Code; and

WHEREAS, the City and Owners have agreed to the terms contained in the development agreement, attached hereto as **Attachment "B"**, which the City finds to be just and reasonable and in the best interests of the City of San Antonio; **NOW THEREFORE:**

BE IT ORDAINED BY THE CITY COUNCIL OF THE CITY OF SAN ANTONIO:

SECTION 1. The City Manager, or his designee is authorized to execute a development agreement between the City of San Antonio and Randal C. Stolte, Susan Stolte, Linda R. Stolte, Stephanie S. Stolte, Hugo C. Stolte, III, owners of the property described in **Exhibits**

JYW 01/30/2020 Item No. 37B

"A" and "B" to Attachment "A", a copy of said development agreement being attached hereto as Attachment "B", containing the terms and conditions governing the development of the PID property, preserving the extraterritorial status of the PID property during the term of the development agreement, and establishing the development agreement as a voluntary petition for annexation providing the City with the option of annexing the PID property in the event of default of the development agreement by the Owners and/or Developer, a subsequent owner or end-buyers of properties developed with the PID in the future or upon the termination date of the development agreement; and any and all other terms and conditions the City Manager finds to be in the City's best interest.

SECTION 2. The City Council of the City of San Antonio ordains that its consent to the County's creation of the PID shall remain in effect so long as the Owners execute the development agreement prior to, but no later than thirty (30) days after the date the County creates the District and comply with the terms of the development agreement.

PASSED AND APPROVED on this 30th day of January, 2020.

MAYOR

Ron Nirenberg

ATTEST:

APPROVED AS TO FORM

Leticia M. Vacek, City Clerk

Andrew Segovia, City Attorney

Enactment Number: 2020-01-30-0073

File Number: 20-1494



City of San Antonio

City Council
January 30, 2020

Item: 37B

Enactment Number:

File Number: 20-1494

2020-01-30-0073

Ordinance approving a 30-year Development Agreement with the land owners of the the Stolte Ranch Special Improvement District consisting of Randal C. Stolte, Susan Stolte, Linda R. Stolte, Stephanie S. Stolte, Hugo C. Stolte, III and the developer, Forestar (USA) Real Estate Group, Inc.

passed

Aye: 11 Nirenberg, Treviño, Andrews-Sullivan, Viagran, Rocha Garcia, Gonzales, Cabello Havrda, Sandoval, Pelaez, Courage and Perry

JYW 01/30/2020 Item No. 37B

ATTACHMENT "A"

Petition for Creation of a Public Improvement District

KENNETH W BROWN, AICP DANIEL ORTIZ JAMES B. GRIFFIN

PAUL M. JUAREZ



JAMES MCKNIGHT
NINA PRADO
CAROLINE MCDONALD
KEVIN DEANDA

112 E. PECAN STREET
SUITE 1360
SAN ANTONIO, TEXAS 78205
TELEPHONE 210.299.3704
BROWNORTIZ.LAW

October 17, 2019

Manuel Leal Manager of Governmental Affairs Bexar County Governmental Affairs Office 101 W. Nueva, Suite 901 San Antonio, Texas, 78205

VIA Hand Delivery

RE: **Petition for Creation of a Public Improvement District**, in accordance with Chapter 382 of the Texas Local Government Code, for Property Generally Located Northwest of the Intersection of Medio Drive and Talley Road (approximately 238.2 acres), in the Extra-Territorial Jurisdiction ("ETJ") of the City of San Antonio, Bexar County, Texas ("Subject Property"); *Our File No. 10088.001*.

Dear Mr. Leal:

On behalf of the Petitioners, Hugo C. Stolte, III, Stephanie S. Stolte, Susan Stolte, Linda R. Stolte, and Randall C. Stolte (Applicants and Property Owners) and Forestar (USA) Real Estate Group, Inc. (Applicant and Developer) we are respectfully submitting the enclosed Petition and Application to the Commissioners Court of Bexar County, requesting the creation of a public improvement district, to be named the "Stolte Ranch Special Improvement District," and the inclusion of the Subject Property therein, all as further described in the Petition and Application. Please find enclosed a full summary of attached documents in the "Table of Contents."

Please note that since the Petition for the Stolte PID was submitted on October 11, 2019, the number of lots for the project has been reduced from 680 to 580 and therefore the Eligible PID Costs reported in the Petition (\$22,700,000) is incorrect and should be reduced to \$21,200,000.

Please do not hesitate to contact our office should you have any questions or need any additional information in connection with this matter.

Thank you,

BROWN & ORTIZ, P.C.

BY:

Caroline McDonald

Enclosures: As Stated

CC: The Honorable County Judge and Commissioners Court of Bexar County, Texas

Office of the City Clerk of the City of San Antonio, Texas

City Council of the City of San Antonio, Texas

Table of Contents

PID Petition	Exhibit 1
County PID Application (Front Page)	Exhibit 2
Applicant Information	Exhibit 3
Signature Pages for Applicant/Property Owner	Exhibit 4
Signature Pages for Applicant/Developer	Exhibit 5
Certificate of Formation and Texas Secretary of State Information for Applicant/Developer	Exhibit 6
PID Summary	Exhibit 7
Aerial Exhibit of PID Boundaries	Exhibit 8
Preliminary Lot Layout	Exhibit 9
Field Notes/Survey Exhibits for PID boundaries	Exhibit 10
Bexar County Appraisal District Information/Tax Certificates	Exhibit 11
Deed Information	Exhibit 12
Summary of Public Improvements and Estimated Costs	Exhibit 13
Financial Projections, Assessed Values, and Build-out Schedule	Exhibit 14
Description of Utility Service Providers, Emergency Service Providers, and Applicable School District	Exhibit 15

KENNETH W BROWN, AICP DANIEL ORTIZ JAMES B. GRIFFIN

BROWN & ORTIZ, P.C.

JAMES MCKNIGHT
NINA PRADO
CAROLINE MCDONALD
KEVIN DEANDA

PAUL M. JUAREZ OF COUNSEL 112 E. PECAN STREET
SUITE 1360
SAN ANTONIO, TEXAS 78205
TELEPHONE 210.299.3704
BROWNORTIZ.LAW

STOLTE RANCH PID DRAFT TIMELINE			
Meet with County Commissioner and with City of San Antonio Staff	August 1st – October 4th October 11th October 12th – November 8th		
Submit Petition for PID to County			
Negotiate Development Agreements w/ City			
County Meeting to Approve Resolution of Intent (hold a hearing to consider and accept the petition and adopt a resolution of intent to establish the PID)	November 19 th (County's internal deadline is November 6 th)		
Planning Commission Meeting (consideration of a formal recommendation for a City resolution granting consent to the establishment of the PID and a City ordinance approving the development agreement)	December 11 th (City's internal deadline is November 26 th)		
City Council Meeting (adopt a resolution granting consent to the establishment of the PID and an ordinance approving a development agreement)	December 12 th (City's internal deadline is November 27 th)		
County Meeting to Create PID and Appoint Board of Directors (the County must approve an order establishing the PID and appointing the PID Board)	January 7 th (County's internal deadline is December 23 rd)		
Board of Directors Organizational Meeting to Call Election *Other items are required by Board post-election (e.g. approval of finance agreement)	January 8 th – January 31 st		
Last Day for Board to Call and Election	February 14, 2020		
Election to Confirm PID and Approve Taxes and Bonds & Voters Affidavits Signed (note that there are numerous election requirements, which are not included herein)	May 2, 2020		
Board Meeting to Canvass Election Results	May 6, 2020		

Page 1 of 1

CONFIDENTIAL & ATTORNEY CLIENT PRIVILEGED

EXHIBIT 1

KENNETH W BROWN, AICP DANIEL ORTIZ JAMES B. GRIFFIN

PAUL M. JUAREZ OF COUNSEL



SUITE 1360
SAN ANTONIO, TEXAS 78205
TELEPHONE 210.299.3704
BROWNORTIZ.LAW

JAMES MCKNIGHT
NINA PRADO
CAROLINE MCDONALO
KEVIN DEANDA

RECEIVED

BEXAR COUNTY CLERK

VIA Hand Delivery

October 11, 2019

Lucy Adame-Clark Bexar County Clerk Office of the Bexar County Clerk 100 Dolorosa, Suite 104 San Antonio, Texas, 78205

RE: Petition for Creation of a Public Improvement District, in accordance with Chapter 382 of the Texas Local Government Code, for Property Generally Located Northwest of the Intersection of Medio Drive and Talley Road (approximately 238.2 acres), in the Extra-Territorial Jurisdiction ("ETJ") of the City of San Antonio, Bexar County, Texas ("Subject Property"); Our File No. 10088.001.

Dear Ms. Adame-Clark:

On behalf of the Petitioners, Hugo C. Stolte, III, Stephanie S. Stolte, Susan Stolte, Linda R. Stolte, and Randall C. Stolte (Property Owners and Applicant) and Forestar (USA) Real Estate Group, Inc. (Applicant and Developer) we are respectfully submitting the enclosed Petition to the Commissioners Court of Bexar County, requesting the creation of a public improvement district to be named the "Stolte Ranch Special Improvement District," and the inclusion of the Subject Property therein, all as further described in the Petition. Please find enclosed:

- 1. A signed Petition;
- 2. A signed and sealed boundary description in the form of Metes and Bounds (Exhibit "A");
- 3. A signed a sealed Survey Map (Exhibit "B"); and
- 4. A signed affidavit by the Petitioners (Exhibit "C").

Please do not hesitate to contact our office should you have any questions or need any additional information in connection with this Petition.

Thank you,

BROWN & ORTIZ, P.C.

BY:

Caroline McDonald

Enclosures: As Stated

CC: The Honorable County Judge and Commissioners Court of Bexar County, Texas Office of the City Clerk of the City of San Antonio, Texas City Council of the City of San Antonio, Texas



PETITION FOR THE CREATION OF A PUBLIC IMPROVEMENT DISTRICT TO BE NAMED THE STOLTE RANCH SPECIAL IMPROVEMENT DISTRICT

STATE OF TEXAS

80 80

COUNTY OF BEXAR

§

TO: THE HONORABLE COMMISSIONERS COURT OF BEXAR COUNTY, TEXAS

The undersigned petitioners ("Petitioners"), acting pursuant to the provisions of Chapter 382 of the Texas Local Government Code, as amended (the "Code"), submit this petition ("Petition") to the Commissioners Court of Bexar County, Texas, to request the creation of a public improvement district, within the extraterritorial jurisdiction ("ETJ") of the City of San Antonio ("City"), Bexar County, Texas ("County"). Specifically, the Petitioners request that the County create a public improvement district and include the property described in Exhibit "A" and Exhibit "B" attached hereto ("Subject Property") within such public improvement district. In support of this Petition, the Petitioners present the following:

Section 1. Petitioner. In compliance with the requirements of the Code, and as determined by the current tax roll of the Bexar County Appraisal District, the Petitioners constitute: the owners representing more than 50% of the appraised value of taxable real property proposed to be included within the public improvement district proposed in this Petition.

Attached to this Petition is a sworn statement of the Petitioners, affirming the Petitioners are the holders of fee simple title to more than fifty-percent (50%) of the appraised value of taxable real property proposed to be included within the District (as defined below) and are the owners representing more than fifty-percent (50%) of all record owners of property within the proposed District or owns taxable real property that constitutes more than fifty-percent (50%) of the area of all taxable real property within the proposed District. The Petitioners request for, and consent to, the creation of the District, as set forth in this Petition. The sworn statements of the Petitioners are attached hereto as **Exhibit** "C" and incorporated herein for all purposes.

<u>Section 2. Name.</u> A public improvement district is being requested, which shall be named the "Stolte Ranch Special Improvement District" (referred to herein as the "District").

Section 3. Boundaries. The proposed boundaries of the District shall include the Subject Property, which is more particularly described in Exhibit "A" and Exhibit "B" attached hereto and incorporated herein for all purposes. The total acreage of the District is approximately 238.2 acres total. None of the land to be included in the District is within the corporate boundaries of any municipality and all of the land proposed to be included in the District is in the extraterritorial jurisdiction of the City and in the County.

Section 4. General Nature of the Proposed Public Improvements. The Petitioners request that the County create a public improvement district and authorize it to engage in economic development projects and grant to the District the powers requested in this Petition. The District proposes to enter into development agreements as are deemed advisable to promote state and local economic development and to stimulate residential and commercial activity in the District. The general nature of the work proposed to be done may include, but is not limited to, onsite roads (including, but not limited to a collector road), bridges and associated utility improvements (water, sewer, and drainage), offsite sewer extension (and if needed, offsite roads, water, and drainage), onsite public improvements for residential lots (sewer, water, streets, and drainage – to include onsite package plant), the improvement and construction of water, sanitary sewer,

drainage, dry utilities (gas and electric), detention ponds, storm sewer, impact fees for capacity, road, landscaping in public rights of way, or sidewalks, right of way acquisition costs, easement acquisition costs, appraisal costs, geotechnical engineering costs, environmental inspection/testing/ and remediation costs, well plugging costs, demolition costs, water and sewer impact fees, floodplain reclamation costs, tree mitigation costs, park/entry/amenity improvement costs, including any cost or expense of purchasing, constructing maintaining, acquiring, owning, operating, repairing, leasing, improving, extending, or paying for inside (i.e. onsite) and outside (i.e. offsite) the district boundaries; flood plain and wetlands regulation and endangered species permits, stormwater permits, including mitigation; and all works, improvements, facilities, plants, equipment, appliances, interest in property, and contract rights needed thereof, and administrative facilities needed in connection therewith, related surveying, engineering, and legal fees, costs and expenses, and all rights of way and other interests in land necessary or convenient in connection therewith, as well as reasonable contingencies, associated with the costs of public improvements. Further, the public improvements financed by the District may include any public improvements in compliance with Chapter 382 and in accordance with the governing laws.

<u>Section 5.</u> <u>Estimated Cost of the Proposed Construction of the Public Improvements.</u> The total estimated capital cost is approximately \$22,700,000. Such costs can be partially offset with the imposition of taxes and the issuance of bonds by the District, as further described herein.

Section 6. Nature of the District & Authority. The District is expressly requested pursuant to Chapter 382 of the Code. The District shall be created for the purposes of a district created and organized under Section 52, Article III, and Section 59, Article XVI of the Texas Constitution, Chapters 380, 381, 382, and 383 of the Code, and for the purposes of creating a program for economic development as provided in Section 52, Article III of the Texas Constitution, and for any other lawful purpose authorized by the governing laws.

The Petitioners specifically request:

- (1) that the County authorize the District to exercise the powers granted under Chapter 382 of the Code;
- (2) that the County delegate to the District all powers that the County is granted pursuant to Chapter 382; and
- (3) that the County authorize the District to engage in economic development projects, as the District may enter into development agreements which are deemed advisable to promote state and local economic development and to stimulate business and commercial activity in the District.
- Section 7. Road Improvements. The Petitioners request that the County designate and approve the proposed onsite and offsite road improvements as a "Road Improvement Project" and designate and approve such Road Improvement Project as a targeted economic development project, which is of an economic benefit to the District, to the Subject Property within the District, and to the County.
- <u>Section 8. Advisory Board.</u> As authorized by the Code, an advisory board may be established by the County to develop and recommend an improvement plan. However, an improvement plan is not necessary or applicable, as the Petitioners do not propose that the District be granted with the power to impose assessments.
- Section 9. Management of the District & Board of Directors. The Petitioners specifically request that the County appoint a seven (7) member Board of Directors to govern the District and approve their respective terms in accordance with Section 382.051 of the Code, as the population of the District is less than 1,000 persons. The Petitioners also request that the County delegate to the District's Board of Directors

the County's powers and duties provided by Chapter 382 of the Code, in order for the Board of Directors to oversee, manage, and govern the District to the fullest extent authorized by the Code.

<u>Section 10. Taxes and Bonds</u>. The Petitioners request that County authorize the District to accomplish its purposes and the costs of services and improvements by imposing and ad valorem tax. The District shall also have the authority to issue bonds, negotiate promissory notes, and other District obligations, as further described herein.

The Petitioners specifically request:

- (1) that the District's proposed improvements be financed and paid for with taxes authorized by Chapter 382 of the Code instead of assessments;
- (2) that the County grant the District authority to impose an ad valorem tax to accomplish the economic development purposes prescribed by Section 52a, Article III, of the Texas Constitution;
- (3) that the County grant the District authority, in accordance with Section 382.152 of the Code, to issue bonds, negotiable promissory notes and other District obligations, which may be secured by District revenue or any type of District taxes, or any combination of taxes and revenue pledged to the payment of bonds; and
- (4) that the County grant the District authority as provided in Sections 382.158 and 382.159 of the Code, regarding borrowing and repayment of costs, respectively.

In regard to the proposed tax rates, the Petitioners specifically request that the County authorize the District to impose an ad valorem tax not to exceed the City's tax rate;

<u>Section 11. Method of Assessment.</u> The Petitioners do not propose that the District be granted the power to impose assessments, and accordingly, the Petitioners are not required to present a Service Plan, an Assessment Plan (including a method of assessment), or to prepare an Assessment Roll. As stated above, the Petitioners request that the District's proposed improvement be financed and paid for with taxes authorized by Chapter 382 of the Code instead of assessments.

<u>Section 12. Method of Assessment.</u> Approval and creation of the District will not obligate the County to provide any funds to finance the proposed public improvements. All costs of the District shall be paid by and apportioned to the District, and not to the County, as a whole.

Section 13. Advisability and Feasibility of the District & Best Interests of the County. The District and its proposed improvements and economic development projects appear feasible and are necessary and advisable for the economy of the District and the County. Additionally, the County may create a public improvement district if the County determines it is in the best interest of the County. The area comprising the District is not presently developed, and therefore, the proposed District is necessary to pay for or finance public improvements and economic development within the District. Furthermore, the District will serve the public purpose of promoting and encouraging new residential development in the District and the County, which will encourage employment and economic activity within the District and the County, as the District and the proposed improvements confer a special benefit on the District, the Subject Property within the District, and the County.

<u>Section 14. Filing with County Clerk.</u> This Petition will be filed with the County Clerk in support of the creation of the District, as described herein.

Section 15. Prayer. This Petition requests that the County create the District, include the Subject Property therein, and grant to the District the powers requested in the Petition. The Petitioners pray that this Petition

be heard and the Commissioners Coertain findings, and enters an Ord Code and as described herein.			
	Signatures on the F	ollowing Pages	

Wherefore, this Petition satisfies all of the requirements of the Code for the creation of the District, and the Petitioner respectfully request the County create the District and include the Subject Property within such District, as described herein.

Respectfully submitted, this 10th day of Systember , 2019.

PETITIONER:

Linda R. Stolte

BY: Linda R. Stolle

ACKNOWLEDGMENT


STATE OF TEXAS

8

COUNTY OF BEXAR

8

by findal stollow.



Notary Public, State of TILM)

Printed Name of Notary IIII ((10) HOUNG

Commission Expiration: 11-07-1021

Wherefore, this Petition satisfies all of the requirements of the Code for the creation of the District, and the Petitioner respectfully request the County create the District and include the Subject Property within such District, as described herein.

Respectfully submitted, this Oth day of Jepumber

PETITIONER:

Randall C. Stolte


BY: Randall C. Stolte

ACKNOWLEDGMENT

STATE OF TEXAS

COUNTY OF BEXAR

This instrument was acknowledgment before me on this 10th day of CIPH mbcr, 2019, by 11 Mail C. Stolle.



Notary Public, State of TIXO

Printed Name of Notary VIIIIA (e) 1140 Oldas

Commission Expiration: 11-01-101

Wherefore, this Petition satisfies all of the requirements of the Code for the creation of the District, and the Petitioner respectfully request the County create the District and include the Subject Property within such District, as described herein.

Respectfully submitted, this // the day of Sept. , 2019.

PETITIONER:

Stephanie S. Stolte

BY:

Stephanie S. Stolte

ACKNOWLEDGMENT

STATE OF TEXAS
COUNTY OF BEXAR

by Stephanics Still.

DEBORAH A. GUERRERO
Notary Public, State of Texas
Comm. Expires 08-12-2022
Notary ID 128353967

Debour a Jerrer Notary Public, State of Texas

Printed Name of Notary: Deborah A Guerrero

Commission Expiration: 8/12/2022

Wherefore, this Petition satisfies all of the requirements of the Code for the creation of the District, and the Petitioner respectfully request the County create the District and include the Subject Property within such District, as described herein.

Respectfully submitted, this 10th day of Suptember

PETITIONER:

Hugo C. Stolte, III


ACKNOWLEDGMENT

STATE OF TEXAS

COUNTY OF BEXAR

000 000 000

This instrument was acknowledgment before me on this tob day of firm ber, 2019, by HUGOC SHOTHILL.



Hum Const John D

Notary Public, State of TtY (1)

Printed Name of Notary Illia (111) + Olday

Commission Expiration: 11-01-102 2

Wherefore, this Petition satisfies all of the requirements of the Code for the creation of the District, and the Petitioner respectfully request the County create the District and include the Subject Property within such District, as described herein.

Respectfully submitted, this 10th day of September

PETITIONER:

Susan Stolte

BY: Susan Stolte
Susan Stolte


ACKNOWLEDGMENT

STATE OF TEXAS

COUNTY OF BEXAR

0000000

This instrument was acknowledgment before me on this the day of frember, 2019,



Jehne Courte Mary

Notary Public, State of \\ \tag{7740}

Printed Name of Notary 11) ilu (cle 140 Oldad

Commission Expiration: 11-01-1017



VG-76-2019-20190205911

File Information

FILED IN THE OFFICIAL PUBLIC RECORDS OF BEXAR COUNTY LUCY ADAME-CLARK, BEXAR COUNTY CLERK

Document Number:

20190205911

Recorded Date:

October 11, 2019

Recorded Time:

3:32 PM

Total Pages:

26

Total Fees:

\$122.00

** THIS PAGE IS PART OF THE DOCUMENT **

** Do Not Remove **

Any provision herein which restricts the sale or use of the described real property because of race is invalid and unenforceable under Federal law

STATE OF TEXAS, COUNTY OF BEXAR

I hereby Certify that this instrument was FILED in File Number Sequence on this date and at the time stamped hereon by me and was duly RECORDED in the Official Public Record of Bexar County, Texas on: 10/11/2019 3:32 PM



JYW 01/30/2020 Item No. 37B

ATTACHMENT "B" Development Agreement