SG/ lj 03/05/2020 # Z-4 CASE NO. Z-2019-10700325

ORDINANCE 2020-03-05-0174

AMENDING THE OFFICIAL ZONING MAP OF THE CITY OF SAN ANTONIO BY AMENDING CHAPTER 35, UNIFIED DEVELOPMENT CODE, SECTION 35-304, OF THE CITY CODE OF SAN ANTONIO, TEXAS BY CHANGING THE ZONING DISTRICT BOUNDARY OF CERTAIN PROPERTY.

* * * * *

WHEREAS, a public hearing was held after notice and publication regarding this amendment to the Official Zoning Map at which time parties in interest and citizens were given an opportunity to be heard; and

WHEREAS, the Zoning Commission has submitted a final report to the City Council regarding this amendment to the Official Zoning Map of the City of San Antonio; **NOW THEREFORE**,

BE IT ORDAINED BY THE CITY COUNCIL OF THE CITY OF SAN ANTONIO:

SECTION 1. Chapter 35, Unified Development Code, Section 35-304, Official Zoning Map, of the City Code of San Antonio, Texas is amended by changing the zoning district boundary of 7.117 acres out of NCB 14689 from "R-6" Residential Single-Family District to "MF-18" Limited Density Multi-Family District.

SECTION 2. A description of the property is attached as **Exhibit** "A" and made a part hereof and incorporated herein for all purposes.

SECTION 3. All other provisions of Chapter 35 except those expressly amended by this ordinance shall remain in full force and effect including the penalties for violations as made and provided for in Section 35-491.

SECTION 4. The Director of Development Services shall change the zoning records and maps in accordance with this ordinance and the same shall be available and open to the public for inspection.

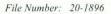
SECTION 5. This ordinance shall become effective March 15, 2020.

PASSED AND APPROVED this 5th day of March, 2020.

M Ron Nirenberg

ATTEST: City Clerk

APPROVED AS TO FORM: Andrew Segovia, City Attorney



City of San Antonio CITY OF SAN ANTONIO **City Council** March 05, 2020

Item: Z-4 File Number: 20-1896

Enactment Number: 2020-03-05-0174

ZONING CASE Z-2019-10700325 (Council District 8): Ordinance amending the Zoning District Boundary from "R-6" Residential Single-Family District to "MF-18" Limited Density Multi-Family District on 7.117 acres out of NCB 14689, generally located in the 8700-8800 block of Oakland Road. Staff and Zoning Commission recommend Approval.

Councilmember Adriana Rocha Garcia made a motion to adopt. Councilmember Jada Andrews-Sullivan seconded the motion. The motion passed by the following vote:

> Aye: 10 Nirenberg, Treviño, Andrews-Sullivan, Viagran, Rocha Garcia, Cabello Havrda, Sandoval, Pelaez, Courage and Perry

1 Gonzales Absent:

SG/lj 03/05/2020 Item No. Z-4

EXHIBIT "A"

Z-2019-10700325



DESCRIPTION FOR A 0.355 ACRE TRACT

A **0.355 acre** tract of land out of the Manuel Tejada Survey No. 89, Abstract No. 741, Bexar County, Texas, said 0.355 acres being the eastern portion of Lot 5, Block 5, N.C.B. 14689, of Babcock Acres, a subdivision recorded in Volume 3025, Page 8, Deed and Plat Records of Bexar County, Texas (D.P.R.)(R1), as conveyed unto Carolyn P. Elms, recorded in Volume 4764, Page 1026, Official Public Records of Bexar County, Texas (O.P.R.)(R2), described in volume 2921, Page 152, O.P.R. (R3), said 0.355 acres being more particularly described by metes and bounds as follows:

BEGINNING at a found 1/2" iron rod for the east corner of this tract, the north corner of a tract of land described as Lot 6, Block 5, conveyed to Joe W. Conrad, recorded in Volume 4364, Page 760, O.P.R., on the southwestern right-of-way line of Oakland Boulevard (60' right-of-way) of said Babcock Acres;

THENCE, **S41° 01' 52"W**, along the southeastern boundary of this tract, the northwestern boundary of said Lot 6, a distance of **94.99 feet** (S41° 11'W 95', R1) to a set 1/2" iron rod with a blue cap stamped "KFW SURVEYING" (SET KFW) for the south corner of this tract, the east corner of a tract of land described as the southwest 65 feet of Lot 5, Block 5, conveyed to Joe W. Conrad, recorded in Volume 3391, Page 1425 O.P.R.;

THENCE, **N58° 53' 58"W**, along the southwestern boundary of this tract, the northeastern boundary of said southwestern 65 feet of Lot 5, a distance of **177.66 feet** (N58° 44' 50"E 177.66', R1) to a SET KFW, for the west corner of this tract, the north corner of said southwest portion of Lot 5, on the southeastern right-of-way line of Redfox Lane (60' right-of-way) of said Babcock Acres;

THENCE, **N41° 01' 52"E**, along the northwestern boundary of this tract and the southeastern right-of-way line of said Redfox Lane, a distance of **65.00 feet** (S41° 11'E 65', R1) to a point, for the north corner of this tract, at the intersection of the southeastern right-of-way line of said Redfox Lane with the southwestern right-of-way of said Oakland Boulevard, from which an iron pipe bears N71° 24' 35"W, a distance of 0.55 feet;

THENCE, along the northeastern boundary of this tract and the southwestern right-of-way of said Oakland Boulevard, the following courses and distances:

- 1. **S74° 31' 28"E**, a distance of **140.10 feet** (S74° 22' 20"E 140.15', R1) to a SET KFW, for an exterior corner of this tract;
- S49° 10' 53"E, a distance of 48.60 feet (S49° 01' 30"E 48.56', R1) to the POINT OF BEGINNING.

CONTAINING: 0.355 acres, Bexar County, Texas, and being described in accordance with a boundary exhibit prepared by KFW Surveying. Bearings are based on NAD83 Texas State Plane South Central Zone.

Job No.:19-103Prepared by:KFW SurveyingDate:December 16, 2019File:S:\Draw 2019\19-103 Babcock Acres\DOCS



Exhibit "A"



Z-2019-10700325



DESCRIPTION FOR A 0.355 ACRE TRACT

A **0.355 acre** tract of land out of the Manuel Tejada Survey No. 89, Abstract No. 741, Bexar County, Texas, said 0.355 acres being the eastern portion of Lot 5, Block 5, N.C.B. 14689, of Babcock Acres, a subdivision recorded in Volume 3025, Page 8, Deed and Plat Records of Bexar County, Texas (D.P.R.)(R1), as conveyed unto Carolyn P. Elms, recorded in Volume 4764, Page 1026, Official Public Records of Bexar County, Texas (O.P.R.)(R2), described in volume 2921, Page 152, O.P.R. (R3), said 0.355 acres being more particularly described by metes and bounds as follows:

BEGINNING at a found 1/2" iron rod for the east corner of this tract, the north corner of a tract of land described as Lot 6, Block 5, conveyed to Joe W. Conrad, recorded in Volume 4364, Page 760, O.P.R., on the southwestern right-of-way line of Oakland Boulevard (60' right-of-way) of said Babcock Acres;

THENCE, S41° 01' 52"W, along the southeastern boundary of this tract, the northwestern boundary of said Lot 6, a distance of **94.99 feet** (S41° 11'W 95', R1) to a set 1/2" iron rod with a blue cap stamped "KFW SURVEYING" (SET KFW) for the south corner of this tract, the east corner of a tract of land described as the southwest 65 feet of Lot 5, Block 5, conveyed to Joe W. Conrad, recorded in Volume 3391, Page 1425 0.P.R.;

THENCE, **N58° 53' 58"W**, along the southwestern boundary of this tract, the northeastern boundary of said southwestern 65 feet of Lot 5, a distance of **177.66 feet** (N58° 44' 50"E 177.66', R1) to a SET KFW, for the west corner of this tract, the north corner of said southwest portion of Lot 5, on the southeastern right-of-way line of Redfox Lane (60' right-of-way) of said Babcock Acres;

THENCE, **N41° 01' 52"E**, along the northwestern boundary of this tract and the southeastern right-of-way line of said Redfox Lane, a distance of **65.00 feet** (S41° 11'E 65', R1) to a point, for the north corner of this tract, at the intersection of the southeastern right-of-way line of said Redfox Lane with the southwestern right-of-way of said Oakland Boulevard, from which an iron pipe bears N71° 24' 35"W, a distance of 0.55 feet;

THENCE, along the northeastern boundary of this tract and the southwestern right-of-way of said Oakland Boulevard, the following courses and distances:

- 1. **S74° 31' 28"E**, a distance of **140.10 feet** (S74° 22' 20"E 140.15', R1) to a SET KFW, for an exterior corner of this tract;
- S49° 10' 53"E, a distance of 48.60 feet (S49° 01' 30"E 48.56', R1) to the POINT OF BEGINNING.

CONTAINING: 0.355 acres, Bexar County, Texas, and being described in accordance with a boundary exhibit prepared by KFW Surveying. Bearings are based on NAD83 Texas State Plane South Central Zone.

Job No.:19-103Prepared by:KFW SurveyingDate:December 16, 2019File:S:\Draw 2019\19-103 Babcock Acres\DOCS

PAESANOS PKWY, SUITE 101, SAN ANTONIO, TX 78231 • P: 210,979,844




Exhibit "A"

79.8441 • KFWEN

Z2019-107000325



DESCRIPTION FOR A 6.762 ACRE TRACT

A **6.762 acre** tract of land out of the Manuel Tejada Survey No. 89, Abstract No. 741, Bexar County, Texas, said 6.762 acres being comprised the following Lots or portions of Lots of Babcock Acres, a subdivision recorded in Volume 3025, Page 8, Deed and Plat Records of Bexar County, Texas (D.P.R.): Lot 1 Block 5, Lot 3 Block 5, Lot 7 Block 5, Lot 10 Block 5, as conveyed unto Joseph P. Conrad, recorded in Volume 6417, Page 1933, Official Public Records of Bexar County, Texas (O.P.R.); Lot 2 Block 5, the southwest ½ of Lot 4 Block 5, Lot 8 Block 5, as conveyed unto Joseph P. Conrad, recorded in Volume 6417, Page 1936, O.P.R.; the northeast ½ of Lot 4 Block 5, as conveyed unto Joseph P. Conrad, recorded in Volume 6417, Page 1936, O.P.R.; the northeast ½ of Lot 4 Block 5, as conveyed unto Joseph W. Conrad, recorded in Volume 16835, Page 347, O.P.R.; the southwest portion of Lot 5 Block 5, Lot 6 Block 5, Lot 12 Block 5, as conveyed unto Joe W. Conrad, Volume 4364, Page 760, O.P.R.; Lot 9 Block 5, as conveyed unto Joe W. Conrad, recorded in Volume 3339, Page 1180, O.P.R., all of said lots being within N.C.B. 14689; said 6.762 acres being more particularly described by metes and bounds as follows:

BEGINNING at a found 1/2" iron rod for a north corner of this tract and said Lot 6, the east corner of the northeastern portion of Lot 5, Block 5, conveyed to Carolyn Elms, recorded in Volume 4764, Page 1026, O.P.R., on the southwestern right-of-way line of Oakland Boulevard (60' right-of-way) of said Babcock Acres;

THENCE, S 49° 10' 53" E, along the northeastern boundary of this tract and said Lot 6, the southwestern right-of-way line of said Oakland Boulevard, a distance of **175.00 feet**, to a set 1/2" iron rod with a blue cap stamped "KFW SURVEYING" (SET KFW) for the east corner of this tract, at the intersection of the southwestern right-of-way line of Oakland Boulevard with the northwestern right-of-way of North Rincon Boulevard (60' right-of-way) of said Babcock Acres;

THENCE, along the southeastern boundary of this tract and said Lots 6, 7, 8, 9, 10, and 12, the northwestern right-of-way line of said North Rincon Boulevard, the following courses and distances:

- 1. **S 41° 01' 52" W**, a distance of **580.01** feet to a SET KFW, for an interior corner of this tract, the south corner of said Lot 9, the east corner of said Lot 10,
- 2. **S 15° 08' 12" W**, a distance of **284.42 feet**, to a SET KFW, for an exterior corner of this tract and said Lot 12,

3421 PAESANOS PKWY, SUITE 101, SAN ANTONIO, TX 78231 • P: 210.979.8444 • F: 210.979.8441 • KFWENGINEERS.COM • Firm #101223-00

Z2019-107000325

S 50° 27' 38" W, a distance of 77.47 feet, to a SET KFW, for the south corner of this tract and said Lot 12, at the intersection of the northwestern right-of-way line of North Rincon Boulevard and the northeastern right-of-way line of Richview Street (60' right-of-way) of said Babcock Acres;

THENCE, N 33°09'08" *W*, along the southwestern boundary of this tract and said Lot 12, Lot 11, and Lot 1, the northeastern right-of-way line of Richview Street, passing at a distance of 297.80 feet an iron pipe found, for a total distance of **479.68 feet** to a point, for the west corner of this tract and said Lot 1, at the intersection of the northeastern right-of-way line of said Richview Street with the southeastern right-of-way line of Redfox Lane (60' right-of-way) of said Babcock Acres, from which a 1/2" iron rod bears N 16° 07' 04" E, a distance of 0.42 feet;


THENCE, N 41° 01' 52" E, along the northwestern boundary of this tract and said Lot 1, Lot 2, Lot 3, southwest 1/2 of Lot 4, northeast 1/2 of Lot 4, and a portion of Lot 5, the southeastern right-of-way line of Redfox Lane, passing at a distance of 200.83 feet a 1" iron pipe, and at a distance of 525.70 feet, to a 1/2" iron rod with plastic cap stamped RPLS 4109, continuing for a total distance of **655.27 feet** to a SET KFW, for a north corner of this tract, the north corner of said southwest portion of Lot 5, the west corner of said northeastern portion of Lot 5;

THENCE, S 58° 53' 58" E, a distance of **177.66** feed along a northeastern boundary of this tract and said southwest portion of Lot 5, the southwestern boundary of said northeast portion of said Lot 5 to a SET KFW, for an interior corner of this tract, the east corner of said southwest portion of Lot 5, the south corner of said northeastern portion of Lot 5 on the northwestern boundary line of said Lot 6;

THENCE, N 41° 01' 52" E, a distance of **94.99 feet**, along a northwestern boundary of this tract, the southeastern boundary line of said northeast portion of Lot 5, the northwestern boundary line of said Lot 6 to the **POINT OF BEGINNING**.

CONTAINING: 6.762 acres, Bexar County, Texas, and being described in accordance with a boundary exhibit prepared by KFW Surveying. Bearings are based on NAD83 Texas State Plane South Central Zone.

Job No.: Prepared by: Date: File: 19-103 KFW Surveying November 18, 2019 S:\Draw 2019\19-103 Babcock Acres\DOCS



121 PAESANOS PKWY, SUITE 101, SAN ANTONIO, TX 78231 • P: 210,979,8444 • F: 210,979,8441 • KEWENGINEERS, COM • Firm #101223-00