HISTORIC AND DESIGN REVIEW COMMISSION November 18, 2020

HDRC CASE NO: 2020-467

ADDRESS: 403 MONTANA

LEGAL DESCRIPTION: NCB 604 BLK B LOT 9 & W 26.04FT OF 10

ZONING: AE-2 CITY COUNCIL DIST.: 2

APPLICANT: OFFICE OF HISTORIC PRESERVATION

OWNER: JAGATH SANTHA

TYPE OF WORK: Recommendation for Historic Landmark Designation

REQUEST:

The Office of Historic Preservation is requesting a recommendation from the Historic and Design Review Commission regarding designation of the property at 403 Montana.

APPLICABLE CITATIONS:

Unified Development Code Sec. 35-606. - Designation Process for Historic Landmarks.

- a. Authority. Requests for landmark designation may only be made by or with the concurrence of the property owner. In instances where a property owner does not consent to the landmark designation, the historic preservation officer shall request a resolution from city council to proceed with the designation process prior to any zoning commission hearing. Notwithstanding the foregoing, a request for landmark designation may be made and approved by the city council. To the extent that this subsection conflicts with any other provisions of this chapter, this paragraph shall control except for buildings, objects, sites, structures, or clusters heretofore designated as local landmarks or districts, National Register landmarks or districts, state historic landmarks or sites, or state archaeological landmarks or sites. Additionally, requests for designation shall be made on a form obtained from the city historic preservation officer through the office of historic preservation. Completed request forms shall be returned to the office of historic preservation for processing. All buildings, objects, sites, structures, or clusters heretofore designated by the city council as historic landmarks under any pre-existing ordinance of the City of San Antonio shall be accorded the protection of properties designated historic landmarks under this chapter and shall continue to bear the words "historic, exceptional" (HE) or "historic, significant" (HS) in their zoning designation.
- b. Designation of Historic Landmarks.
 - 1. **Initiation**. Any person, the historic and design review commission, zoning commission, the historic preservation officer, or the city council may initiate a historic landmark designation by filing an application with the historic preservation officer. Requests for designation shall be made on a form obtained from the city historic preservation officer. Completed request forms shall be returned to the office of historic preservation for processing. Owner consent for historic landmark designation shall be required unless a city council resolution to proceed with the designation has been approved. Additionally, owners may submit with the application a written description and photographs or other visual material of any buildings or structures that they wish to be considered for designation as non-contributing to the historic landmark.
 - 2. **Decision.** The historic preservation officer shall refer a completed application for historic landmark designation to the historic and design review commission. Property owners of proposed historic landmarks shall be notified of the historic and design review commission hearing by the historic preservation officer by mail prior to a historic and design review commission hearing for historic landmark designation. Notice to property owners shall state the place, date, time and purpose of the historic and design review commission hearing. The historic preservation officer shall also send notice of the meeting to any registered neighborhood associations located within the proposed district boundary. The historic and design review commission shall make and forward its recommendation to the zoning commission within forty-five (45) days from the date of submittal of the designation request by the historic preservation officer. Upon submittal of the historic and design review commission's recommendation, the proposed historic district or landmark designation shall be submitted to the zoning commission for its review recommendations along with its finding of historic significance. The zoning commission and the city council shall process the application as prescribed in section 35-421 of this chapter and this section. The zoning commission shall schedule a hearing on the historic and design review commission recommendation to be held within sixty (60) days of receipt of such recommendation and shall forward its recommendation to city council which shall schedule a hearing to

be held within sixty (60) days of council's receipt of such recommendation. Upon passage of any ordinance designating a historic landmark, or removing or upgrading the designation of historic, the city clerk shall send notice of the fact by mail to the owner or owners of affected property.

FINDINGS:

- a. On September 2, 2020, the Historic and Design Review Commission approved a Finding of Historic Significance for the property at 403 Montana. On October 8, 2020, City Council approved Resolution 2020-10-08-0045R initiating a change in zoning for the property to include a historic landmark overlay. As a step in the zoning process, a recommendation regarding the proposed designation is required from the HDRC.
- b. The City offers a tax incentive for the substantial rehabilitation of historic properties because historic landmarks possess cultural and historical value and contribute to the overall quality and character of the City and its neighborhoods. If historic designation is approved, rehabilitation and restoration work may be eligible for this incentive. State and Federal tax incentives are also available for properties listed on the National Register of Historic Places and provide substantial relief for rehabilitation projects.
- c. City Council has the ultimate authority to approve the historic designation zoning overlay. A recommendation from HDRC will be forwarded to City Council.
- d. Per UDC Sec. 35-453, once the commission makes a recommendation for designation, property owners must receive a written approval (a Certificate of Appropriateness) for any exterior work until the City Council makes their final decision.

RECOMMENDATION:

Staff recommends that the Historic and Design Review Commission recommend approval of historic landmark designation of 403 Montana based on finding a.

CASE MANAGER: Jessica Anderson

City of San Antonio One Stop



December 10, 2019 1:500 0.004 0.008 0.016 mi drawGraphics_poly CoSA Parcels 0.005 0.01 0.02 km User drawn polygons **BCAD Parcels** CoSA Addresses Recorded Plats Community Service Centers CoSA **Preliminary Plats** Pre-K Sites **COSA City Limit Boundary**

HISTORIC AND DESIGN REVIEW COMMISSION COMMISSION ACTION

This is not a Certificate of Appropriateness and cannot be used to acquire permits

September 2, 2020

HDRC CASE NO: 2019-736

ADDRESS: 403 MONTANA

LEGAL DESCRIPTION: NCB 604 BLK B LOT 9 & W 26.04FT OF 10

APPLICANT: Office of Historic Preservation - 839966 PO Box

OWNER: Jagath Santha - 451 E Ramport

REQUEST:

The Office of Historic Preservation requests a finding of historic significance for the property located at 403 Montana.

FINDINGS:

a. On November 6, 2019, a demolition application was submitted to the Office of Historic Preservation by Hector Martinez on behalf of the property owner of the structure at 403 Montana, located in the Alamodome Gardens neighborhood of District 2. OHP staff researched the property to determine eligibility during the 30-day review period provided by UDC 35-455. OHP staff sent the property owner written notice of eligibility by both post and email on November 27, 2019.

b. If the HDRC agrees with the request, OHP will seek concurrence from the owner. If the owner is in favor of designation, the request may proceed in the designation process and will be presented to the Zoning Commission. In the case where an owner is not in favor, OHP must first forward the recommendation of the HDRC to City Council for consideration of a resolution to initiate the landmark designation process as outlined in UDC 35-606. If the HDRC does not agree with the request, a resolution from City Council to initiate the landmark designation will not be sought.

c. DEMOLITION AND DESIGNATIONS COMMITTEE: The Demolition & Designation Committee (DDC) held a site visit on December 11, 2019. Notes from the visit are included in the case file.

d. CASE HISTORY: This case was initially placed on the December 18, 2019, HDRC agenda. The property owner withdrew his request to demolish to explore other options. To accommodate, OHP staff agreed to pause their request for a finding of historic significance. City suspension of public hearings due to COVID-19 further delayed the case; staff notified the property owner of this delay by email on March 30, 2020. Staff reached out to the property owner starting June 1, 2020, to confirm a date for this hearing.

e. HISTORIC CONTEXT: The property at 403 Montana is a one-and-a-half-story Queen Anne residence built in 1897 for Nicholas Lee Petrich of Petrich-Saur Lumber and designed by Frederick Bowen Gaenslen. It is located in the Alamodome Gardens neighborhood of City Council District 2. Jagath Santha currently owns the property. Staff has identified Alamodome Gardens as an eligible local historic district. Nicholas Lee Petrich, who went by N. Lee Petrich, founded the Petrich-Saur Lumber Company in 1907 and served as its first president. Petrich remained president of the lumber company until his death in 1933. Petrich-Saur Lumber remained in business until 1976. Frederick Bowen Gaenslen, a noted practitioner of Romanesque ecclesiastical architecture, was commissioned in the design of many Catholic churches and related buildings in Texas. Born in San Antonio, Gaenslen began practicing architecture in San Antonio in 1894 with his cousin Francis J. Bowen before starting his own practice in 1897. He was active until about 1931. Examples of his work in San Antonio include the chapel at Incarnate Word (1907); Our Lady of the Lake Convent (1907); St. Anthony Catholic School (1909); St. Gerard's church, rectory, and school (1921-22); and St. Mary's Catholic Church (1924). The house at 403 Montana represents an early example of Gaenslen's work in San

Antonio. The house includes many characteristics of the Queen Anne style, namely heavy turned columns with solid spandrels on the porch, an asymmetrical façade, shingles and other decorative exterior finishes "to avoid smooth-walled appearance," a recessed upper-floor porch, brackets accentuating overhangs, and a second-story porch over entry.

f. SITE CONTEXT: The property at 403 Montana is a one-and-a-half-story Queen Anne residence built in 1897. It is located in the Alamodome Gardens neighborhood of City Council District 2. It is located on the southwest corner of a block bounded to the south by Montana St, the west by S Mesquite, the north by Omaha St, and the west by S Hackberry. The immediate area is largely residential, but both the Alamodome and the Tower of the Americas are visible from the intersection next to the subject structure. The corner south of the subject structure is vacant. Sidewalks are set directly next to the road, with setbacks ranging from roughly six feet to more than 10 feet. g. ARCHITECTURAL DESCRIPTION: The house has a Dutch hip roof with intersecting gables and dormers with returns; the material is composition shingle. Windows are primarily one-over-one wood sash, with fixed divided-lite window at the west end of the front porch. Many windows retain their one-over-one wood screens. The first story is clad in wood lap siding; the upper story is clad in wood shingles. The southern/primary elevation has a prominent central mass consisting of a second-story porch over the entry, which is recessed in a porch with heavy turned columns with solid spandrels. A dormer with a clipped gable extends to the east, giving the historic mass of the house an asymmetrical appearance. The west end of the house includes two single-story additions; phases are marked by a vertical break in the west elevation, with the northwestern addition protruding slightly. The west gable is divided in half and closed at the top with returns at the bottom. The rear porch, with heavy turned columns and a balustrade with turned balusters, has been partially screened in. The upper story has a small dormer at center, with a larger asymmetrical dormer to the west. Character-defining features of 403 Montana include an asymmetrical façade; a Dutch hip roof with intersecting gables and dormers; one-over-one wood windows with screens (where present) and a fixed divided-lite window on the front porch; heavy turned columns, balustrades, and solid spandrels where present on all porches; a second-story porch over entry; and shingle cladding on the upper story with lap siding on the first story.

h. EVALUATION: In order to be eligible for historic landmark designation, properties shall meet at least three (3) of the 16 criteria listed. Staff evaluated the structure against all 16 criteria and determined that it was consistent with UDC sec. 35-607(b):

- 3. Its identification with a person or persons who significantly contributed to the development of the community, county, state, or nation; the house was built for Nicholas Lee Petrich, founder and first president of Petrich-Saur Lumber Company.
- 4. Its identification as the work of a master builder, designer, architect, or landscape architect whose individual work has influenced the development of the community, county, state, or nation; the house is an early example of the work of prominent local architect Frederick Gaenslen, who practiced from 1894 to about 1931.
- 5. Its embodiment of distinguishing characteristics of an architectural style valuable for the study of a period, type, method of construction, or use of indigenous materials; 403 Montana is an example of a Queen Anne-style residence.
- 13. It bears an important and significant relationship to other distinctive structures, sites, or areas, either as an important collection of properties or architectural style or craftsmanship with few intrusions, or by contributing to the overall character of the area according to the plan based on architectural, historic or cultural motif; Alamodome Gardens, historically known as Historic Gardens, has been identified by staff as an eligible local historic district.

 I. The City offers a tax incentive for the substantial rehabilitation of historic properties because historic landmarks possess cultural and historical value and contribute to the overall quality and character of the City and its neighborhoods. If historic designation is approved, rehabilitation and restoration work may be eligible for this incentive. State and Federal tax incentives are also available for properties listed on the National Register of Historic Places and provide substantial relief for rehabilitation projects.
- j. If the HDRC approves the Finding of Historic Significance, then the recommendation for designation is submitted to the zoning commission. The Zoning Commission will schedule a hearing and then forward its recommendation to the City Council. City Council has the ultimate authority to approve the historic designation zoning overlay. k. Per UDC Sec. 35-453, once the Commission makes a recommendation for designation, property owners must receive a written approval (a Certificate of Appropriateness) for any exterior work until the City Council makes their final decision.

RECOMMENDATION:

Staff recommends approval of a finding of historic significance and direction to process a request on behalf of the HDRC to City Council to consider a resolution to initiate designation of 403 Montana based on findings a through h.

COMMISSION ACTION:

Approved as submitted.

Shanon Shea Miller

Historic Preservation Officer

RESOLUTION 2020 - 10 - 08 - 0045R

TO INITIATE HISTORIC LANDMARK DESIGNATION FOR 403 MONTANA, LOCATED IN CITY COUNCIL DISTRICT 2, AND TO WAIVE THE APPLICATION FEES, TOTALING \$842.70.

* * * * *

WHEREAS, the City's historic preservation program is designed to preserve, protect, and enhance historically, culturally, architecturally, and archaeologically significant sites and structures which impart a distinct aspect to the City and serve as visible reminders of the City's culture and heritage; and

WHEREAS, on September 2, 2020, the Historic and Design Review Commission identified the structure located at 403 Montana, located in the Alamodome Gardens Neighborhood of City Council District 2, as having Historic Significance; and

WHEREAS, City Council seeks to initiate historic landmark designation of 403 Montana, San Antonio, Texas in accordance with Texas Government Code Chapter 211 and City Code of San Antonio, Texas, Chapter 35, Unified Development Code; NOW THEREFORE:

BE IT RESOLVED BY THE CITY COUNCIL OF THE CITY OF SAN ANTONIO:

SECTION 1. City Council directs City staff to initiate historic landmark designation of the property located at 403 Montana, San Antonio Texas 78203, and waive all related application fees, totaling \$842.70.

SECTION 2. This Resolution shall be effective immediately upon passage by eight affirmative votes; otherwise it shall be effective on the tenth day after passage.

PASSED AND APPROVED this 8th day of October 2020.

Ron Nirenberg

ATTEST:

APPROVED AS TO FORM:

Tina I Flores City Clerk

Andrew Segovia, City Attorney



City of San Antonio

City Council October 08, 2020

Item: 15

File Number: 20-5606

Enactment Number:

2020-10-08-0045R

Resolution to initiate historic landmark designation for 403 Montana and waive application fees totaling \$842.70. [Lori Houston, Assistant City Manager; Shanon Shea Miller, Director, Office of Historic Preservation].

Councilmember Roberto C. Treviño made a motion to approve. Councilmember Adriana Rocha Garcia seconded the motion. The motion passed by the following vote:

Aye: 10 Nirenberg, Treviño, Andrews-Sullivan, Viagran, Rocha Garcia, Gonzales, Cabello Havrda, Sandoval, Pelaez and Courage

Absent: 1 Perry



Statement of Significance

Property Address: 403 Montana

1. Application Details

Applicant: Office of Historic Preservation Type: Historic Landmark Designation Date Received: 27 November 2019

2. Findings

The property at 403 Montana is a one-and-a-half-story Queen Anne residence built in 1897 for Nicholas Lee Petrich¹ of Petrich-Saur Lumber and designed by Frederick Bowen Gaenslen.² It is located in the Alamodome Gardens neighborhood of City Council District 2. Jagath Santha currently owns the property.

Historic Gardens, now known as Alamodome Gardens, is located on San Antonio's near Eastside, east of the Denver Heights and Highland Park neighborhoods and just a block east of the Alamodome parking lot. East San Antonio was platted in the latter half of the 19th century, with most subdividing and development occurring from the late 1800s through the 1940s. The expansion of the highway system in the United States in the 1950s and 60s as well as revitalization projects through the decades have resulted in significant loss of historic fabric related to black culture in San Antonio. Construction of the Alamodome began in 1990 on the site of Alamo Iron Works;³ after its completion, the neighborhood identified itself as Alamodome Gardens Neighborhood Association. Staff has identified Alamodome Gardens as an eligible local historic district.

Nicholas Lee Petrich, who went by N. Lee Petrich, founded the Petrich-Saur Lumber Company⁴ in 1907⁵ and served as its first president.⁶ The company was responsible for numerous houses and neighborhoods during San Antonio's building boom in the 1920s. Petrich planned the development of the 2100 block of Gramercy place and also contributed homes to Woodlawn Park.⁷ Petrich remained president of the lumber company until his death in 1933.⁸ Petrich-Saur Lumber remained in business until 1976.⁹

Frederick Bowen Gaenslen, a noted practitioner of Romanesque ecclesiastical architecture, was commissioned in the design of many Catholic churches and related buildings in Texas. He was born in San Antonio and graduated from St. Mary's College before attending MIT, where he studied architecture. He began practicing architecture in San Antonio in 1894 with his cousin Francis J. Bowen before starting his

¹ Light Flashes (notices). "N. L. Petrich has acquired a permit to build a dwelling at the corner of Mesquite and Montana streets, Ward 7, to cost \$1,000." San Antonio *Daily Light*, Wednesday, 25 August 1897, p. 6.

² Mechanics and Builders Lien: Nicholas Lee & Mary Petrich to John E. Martin. 10 May 1897, VI, p. 6.

³ Gerlach, Jeremy T. "Denver Heights struggles for renewal in shadow of Alamodome." mySA. Accessed 29 July 2019.

⁴ "Petrich Funeral Set." San Antonio *Light*, Sunday, 12 June 1949, p. 3-D.

⁵ "After 68 years, Petrich-Saur Lumber Company, 104 Lamar Street, is closing its doors!" (ad). San Antonio *Express*, Thursday, 18 December 1975, p. 2-F.

⁶ "Petrich Funeral Set." San Antonio *Light*, Sunday, 12 June 1949, p. 3-D.

⁷ "Petrich Announces Block of \$25,000 Homes for Woodlawn Park." San Antonio *Light*, Sunday, 20 May 1928, Part seven, p. 2.

^{8 &}quot;Lumberman Dies of Rifle Shot." San Antonio *Express*, Monday morning, 1 January 1934, p. 14.

⁹ "Complete Liquidation, Petrich-Saur Lumber Co." (ad). San Antonio *Express-News*, Wednesday, 11 February 1976, p. 29.



own practice in 1897. He was active until about 1931. Examples of his work in San Antonio include the chapel at Incarnate Word (1907); Our Lady of the Lake Convent (1907); St. Anthony Catholic School (1909); St. Gerard's church, rectory, and school (1921-22); and St. Mary's Catholic Church (1924). The house at 403 Montana represents an early example of Gaenslen's work in San Antonio. Gaenslen died in 1941. 11

A Sanborn Fire Insurance map from 1904, the first year the block was included in the maps, shows the original footprint of the residence, which included a stable at the northwest corner of the parcel. The stable is no longer present. The map confirms the presence of an addition and one modification to the home: the single-story mass along the west side of the home appears to have been added in two phases, and the eastern half of the rear porch has been enclosed. Staff also identified another addition and two modifications to historic fabric during a site visit: an enclosed staircase was added to the east end of the patio; the east-facing dormer was extended, identifiable by a change in cladding material from shingle to wood lap; and the second-story porch on the primary elevation was enclosed, though the balustrade appears original. Staff was unable to confirm when the additions and modifications were made. Further research may reveal more information.

The house includes many characteristics of the Queen Anne style, namely heavy turned columns with solid spandrels on the porch, an asymmetrical façade, shingles and other decorative exterior finishes "to avoid smooth-walled appearance," a recessed upper-floor porch, brackets accentuating overhangs, and a second-story porch over entry. ¹²

3. Architectural Description

The property at 403 Montana is a one-and-a-half-story Queen Anne residence built in 1897. It is located in the Alamodome Gardens neighborhood of City Council District 2. It is located on the southwest corner of a block bounded to the south by Montana St, the west by S Mesquite, the north by Omaha St, and the west by S Hackberry. The immediate area is largely residential, but both the Alamodome and the Tower of the Americas are visible from the intersection next to the subject structure. The corner south of the subject structure is vacant. Sidewalks are set directly next to the road, with setbacks ranging from roughly six feet to more than 10 feet. A red concrete sidewalk leads from the right of way to the front door of the property, with a thinner sidewalk to the west leading to an alternate entrance set in an addition to the residence. The backyard is fenced in chain link with a gate at the end of a driveway coming off Mesquite. North of the driveway is a pedestrian gate leading to a red concrete staircase and another door with stoop on the west end of the house. The house has an old-growth tree in the backyard and a large palm tree in the front yard near the southwest corner of the structure.

The house has a Dutch hip roof with intersecting gables and dormers with returns; the material is composition shingle. Windows are primarily one-over-one wood sash, with fixed divided-lite window at the west end of the front porch. Many windows retain their one-over-one wood screens. The first story is clad in wood lap siding; the upper story is clad in wood shingles. The southern/primary elevation has a prominent central mass consisting of a second-story porch over the entry, which is recessed in a porch with heavy

¹⁰ Recorded Texas Historic Landmark Markers: 2008 Official Texas Historical Marker Sponsorship Application Form. St. Anthony School, 205 W. Huisache, San Antonio, TX 78212

¹¹ "F. B. Gaensler [sic] Rites Planned." San Antonio *Light*, Tuesday, 28 January 2941, p. 10-B.

¹² McAlester, Virginia. A Field Guide to American Houses: The definitive guide to identifying and understanding America's domestic architecture. Knopf, 2015, p. 344-46.

turned columns with solid spandrels. The partial porch extends to the east. A dormer with a clipped gable extends to the east, giving the historic mass of the house an asymmetrical appearance. The west end of the house includes two single-story additions; phases are marked by a vertical break in the west elevation, with the northwestern addition protruding slightly. The west gable is divided in half and closed at the top with returns at the bottom.

The rear porch, with heavy turned columns and a balustrade with turned balusters, has been partially screened in. A rear entrance is located on the west side of the porch. The upper story has a small dormer at center, with a larger asymmetrical dormer to the west.

Character-defining features of 403 Montana include:

- Asymmetrical façade
- Dutch hip roof with intersecting gables and dormers
- One-over-one wood windows with screens (when present) and fixed divided-lite window on front porch
- Heavy turned columns, balustrades, and solid spandrels where present on all porches
- Second-story porch over entry
- Shingle cladding on upper story with lap siding on the first story

4. Landmark Criteria

403 Montana meets the following criteria under UDC 35-607(b):

- 3: Its identification with a person or persons who significantly contributed to the development of the community, county, state, or nation; the house was built for Nicholas Lee Petrich, founder and first president of Petrich-Saur Lumber Company.
- 4: Its identification as the work of a master builder, designer, architect, or landscape architect whose individual work has influenced the development of the community, county, state, or nation; the house is an early example of the work of prominent local architect Frederick Gaenslen, who practiced from 1894 to about 1931.
- 5: Its embodiment of distinguishing characteristics of an architectural style valuable for the study of a period, type, method of construction, or use of indigenous materials; 403 Montana is an example of a Queen Anne-style residence.
- 13: It bears an important and significant relationship to other distinctive structures, sites, or areas, either as an important collection of properties or architectural style or craftsmanship with few intrusions, or by contributing to the overall character of the area according to the plan based on architectural, historic or cultural motif; Alamodome Gardens, historically known as Historic Gardens, has been identified by staff as an eligible local historic district.

5. Staff Recommendation

A property must meet at least three of the 16 criteria used to evaluate eligibility for landmark designation, and this assessment determines that 403 Montana meets this threshold. Therefore, staff recommends a finding of historic significance for the property at 403 Montana. Further research may reveal additional significance associated with this property.




Staff finds the two-phase addition to the west end of the house, the addition to the east-facing dormer (the section without shingles), the second-story porch enclosure, and the staircase west of the rear porch noncontributing to the eligible landmark.



Primary/south elevation; the shed-roofed mass to the left is considered noncontributing by staff.





West elevation







Rear/north elevation





East elevation





Portion of west elevation staff considers noncontributing to the eligible landmark. Image captured from Google street view, accessed 10 December 2019.

stolen this morning.

-N. L. Petrich has secured a permit to build a dwelling at the corner of Mesquite and Montana streets, Ward 7, to cost \$1,000.

-Mayor Callaghan was busy inter-

Notice of building permit issued to N. L. Petrich, San Antonio Daily Light, Wednesday, 25 August 1897, p. 6.

MONDAY MORNING, JANUARY 1, 1992

KILLED - Nicholas Lee Petrick, 62, shown below, was accidentally shot and killed Sunday with his own rifle while hunting at a lodge 18 miles north of San Antonio.



RAINFALL THIRD **BELOW NORMAL**

Year Also Shows 3 Degrees A Day of Excess Temperature

San Antonio rainfall during years ago. 1933 was over one-third below the long-time average, according to the U. S. Weather Bureau, indicating why the range country of South and West Texas is in distress. Several times during the year rain was and three brokens, william is creating the year rain was and three nieces.

UMBERMAN DIES OF RIFLE SHOT

Nicholas Lee Petrich, 62 . **Hunting Accident Victim** Last Day of Season

Nicholas Lee Petrich, 62, lumberman, was accidentally shot to death Sunday at 10 a. m., while, with six other men, taking advantage of the last day of the deer hunting season, at their hunting club 18 miles north of San Antonio off the Blanco Road.

The men were coming into camp, and as Petrich was somewhat delayed, Alex Thomas and Homer Rogers went out to investi-gate, and found him standing between wires of a fence dead.

Barbs of one of the wires had become fastened in his trousers, and it is believed efforts to free himself from the barbs caused the nations: from the barbs caused the accidental discharge of his high-powered rifle. The builet pierced his neck, and although he was near camp, he was unable to call to his hunting companions.
Other members of the hunting

other members of the hunting party were Martin Lindsley, Roy Campbell, former customs collector here: Henry C. McDavilt, former assistant superimentant of the Petrick-Sauer Lumber Company, of which N. Lee Petrich was presi-dent, and Allen Wadley.

Funeral arrangements will be announced later by Porter Loring, N. L. Petrich was a native San Antonian, son of Nicholas Petrich, who died 10 years ago, and Mrs. Appolonia Petrich, who died two

Survivors

N. L. Petrich's obituary, San Antonio

Express, Monday morning, 1 January 1934, p. 14.

Petrich Funeral Sel

Mrs. Mary R. Fetrich, 76, of

516 Nolan st., died Saturday.
She was the widow of N. Lee
Petrich, founder and first president of the Petrich-Saur Lumber co.

A native of Oakland, Miss., she had resided in San Antonio 70 years. She was a member of St. Mary's Catholic church and the Queen's Daughters. She was widely known for her charity works,

Funeral services will be held at 9 a, m. Tuesday at St. Mary's church with interment in St.

Mary's cemetery under direction of Zizik-Kearns Funeral home.

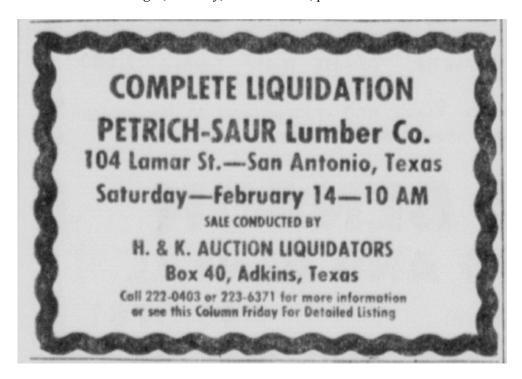
She is survived by a brother, Benjamin A. Pfeffering; nephews, Claude E. King jr., Robert C. H. Lee and W. Cyril Petrich, all of San Antonio, and J. Ellis Petrich, New Orleans; and nicces, Blanche Elise Petrich and Anita Louise Petrich.

Mary Petrich's obituary, stating that N. Lee Petrich was president and founder of Petrich-Saur Lumber Co. San Antonio Light, Sunday, 12 June 1949, p. 3-D.





Ad in San Antonio Light, Tuesday, 7 March 1911, p. 6.



Ad in San Antonio Express-News, Wednesday, 11 February 1976, p. 29.

1901 S. ALAMO ST, SAN ANTONIO, TEXAS 78204



ILY UNC KICO. Donn note are recreit xar to anchor the cord to the ground. the : to ne-Was en-Funeral services were arranged

1z-

an

ian

uss ıir-

.tive

med

and

pre-

ons:

the

vere

Les-

oys' Tuesday for Fred Bowen Gaensler, 71, 101 Third street, retired San ison Antonio architect, who died at his home late Monday.

Mrs. Gaensler told police her husband had complained of being ill all Monday afternoon. She said he was sitting in their apartment playing cards when he suddenly slumped retu In his chair.

Mrs. Gaensler called a fire department inhalator squad, which worked over the body 30 minutes. A physician from Robert B. Green hospital pronounced him dead.

Rosary will be recited at Zizik-Kearns Funeral home at 7:30 p. m. Tuesday, with services Wednesday at 8:45 a. m. at the home and at 9 a. m. at St. Mary's Catholic church. Requiero mass will be offered by the Rev. Charles Haas. Interment will follow in San Fernando cemetery.

Survivors include the wldow, Mrs. Neva Gaenslen; daughter, Mrs. James M. Morrow of Houston; sisıtive. as ters, Mrs. Mary C. Wageniehr and con- Miss Bessie Gaenslen, both of San lcts; Antonio; brother, George R. etta Gaenslen of San Antonio, and two grandsons, William and alter James lon: Morrow Jr. of Houston, ame Gaensten was a life-long

rillo, dent of San Antonio. ···· - 🌣 --

McL rilgh: disc ques ous to a T Mor

Ligh Dla

prol mu Ιì volt rea alst fori

ls i եսելը I wiii the con

for as B.

Frederick Bowen Gaenslen's obituary. San Antonio *Light*, Tuesday, 28 January 2941, p. 10-B.

Bexar CAD

Property Search Results > 106412 SANTHA JAGATH M for Year 2020

Tax Year: 2020

Legal Description: NCB 604 BLK B LOT 9 & W 26.04FT OF 10

AE-2

3059596

617A6

Property

Α	C	c	o	u	n	t

Property ID: 106412

Geographic ID: 00604-002-0090

Real

Type: 001 Property Use Code:

Single Family Property Use Description:

Protest

Protest Status: OP(OPEN PROTEST)

Informal Date: Formal Date:

Location

Address: **403 MONTANA ST** Mapsco:

SAN ANTONIO, TX 78203

Neighborhood: S. OF COMMERCE TO M.L.K. (SA Map ID:

Neighborhood CD: 57101

Owner

Name: SANTHA JAGATH M Owner ID: 3194564

Mailing Address: 120 E HIGHLAND BLVD % Ownership: 100.0000000000%

SAN ANTONIO, TX 78210

Exemptions:

Zoning:

Agent Code:

Values

(+) Improvement Homesite Value: \$59,880

(+) Improvement Non-Homesite Value: \$0

(+) Land Homesite Value: \$77,400

(+) Land Non-Homesite Value: \$0 Ag / Timber Use Value

(+) Agricultural Market Valuation: \$0 \$0 \$0 (+) Timber Market Valuation: \$0

(=) Market Value: \$137,280

(–) Ag or Timber Use Value Reduction: \$0

(=) Appraised Value: \$137,280

(-) HS Cap: \$0

(=) Assessed Value: \$137,280

Taxing Jurisdiction

Owner: SANTHA JAGATH M % Ownership: 100.0000000000%

Total Value: \$137,280

Entity	Description	Tax Rate	Appraised Value	Taxable Value	Estimated Tax
06	BEXAR CO RD & FLOOD	0.023668	\$137,280	\$137,280	\$32.49
08	SA RIVER AUTH	0.018580	\$137,280	\$137,280	\$25.51
09	ALAMO COM COLLEGE	0.149150	\$137,280	\$137,280	\$204.75
10	UNIV HEALTH SYSTEM	0.276235	\$137,280	\$137,280	\$379.21
11	BEXAR COUNTY	0.277429	\$137,280	\$137,280	\$380.85
21	CITY OF SAN ANTONIO	0.558270	\$137,280	\$137,280	\$766.40
57	SAN ANTONIO ISD	1.502300	\$137,280	\$137,280	\$2,062.36
CAD	BEXAR APPRAISAL DISTRICT	0.000000	\$137,280	\$137,280	\$0.00
SA011	San Antonio TIF #11 Inner City	0.000000	\$137,280	\$137,280	\$0.00
	Total Tax Rate:	2.805632			
				Taxes w/Current Exemptions:	\$3,851.57
				Taxes w/o Exemptions:	\$3,851.57

Improvement / Building

Improvement #1:	Residential State Code:	A1 Living Area:	2853.0 9	sqft Val t	ie: \$59,880
Type	Description	Class CD	Exterior Wall	Year Built	SQFT
LA	Living Area	A - WS		1900	1907.0
ENC	Enclosure	A - NO		1900	128.0
OP	Attached Open Porch	A - NO		1900	120.0
OP	Attached Open Porch	A - NO		1900	96.0
OP2	Attached 2nd story porch	A - NO		1900	100.0
LA2	Living Area 2nd Level	A - WS		1900	946.0

Land

#	Type	Description	Acres	Sqft	Eff Front	Eff Depth	Market Value	Prod. Value
1	RES	R/1 Family not Farm Single	0.1723	7505.00	79.00	95.00	\$77,400	\$0

Roll Value History

Year	Improvements	Land Market	Ag Valuation	Appraised	HS Cap	Assessed
2021	N/A	N/A	N/A	N/A	N/A	N/A
2020	\$59,880	\$77,400	0	137,280	\$0	\$137,280
2019	\$159,390	\$61,920	0	221,310	\$139,319	\$81,991
2018	\$134,090	\$61,920	0	196,010	\$121,473	\$74,537
2017	\$104,290	\$33,440	0	137,730	\$69,969	\$67,761

Deed History - (Last 3 Deed Transactions)

#	Deed Date	Туре	Description	Grantor	Grantee	Volume	Page	Deed Number
1	10/9/2019	GWD	General Warranty Deed	REITHE LLC	SANTHA			20190206253

						JAGATH M	
2	2	6/27/2019	GWD	General Warranty Deed	LONG GLEN CAROL	REITHE LLC	20190123169

2021 data current as of Oct 12 2020 1:29AM.
2020 and prior year data current as of Oct 9 2020 7:21AM
For property information, contact (210) 242-2432 or (210) 224-8511 or email.

For website information, contact (210) 242-2500.

Website version: 1.2.2.31

Database last updated on: 10/12/2020 1:29 AM

© N. Harris Computer Corporation



27 November 2019

Jagath Santha 451 E Pampart San Antonio, TX 78216

RE: Eligibility for Historic Designation for 403 Montana

Mr. Santha,

Your property at 403 Montana has been identified by the Office of Historic Preservation (OHP) as a significant historic structure and is eligible for local landmark designation. Local landmarks are properties that are recognized by the City of San Antonio for their architectural, historical, and/or cultural significance. By designating your property as a landmark, you will become eligible for historic tax incentives and will continue your stewardship of the significant historic property you own.

The Historic and Design Review Commission will consider a finding of historic significance for this property at their public meeting on December 18, 2019. The meeting will be held in the Board Room on the first floor of the Development Services Building, 1901 S Alamo, San Antonio, TX 78204. The meeting time has not yet been set, so staff will confirm with you once that has been determined.

403 Montana is a Queen Anne-style residence built in 1897 for N. Lee Petrich of Petrich-Saur Lumber and designed by prominent San Antonio architect Frederick Gaenslen. Gaenslen, a noted practitioner of Romanesque ecclesiastical architecture, was commissioned in the design of many Catholic churches and related buildings in Texas; examples of his work in San Antonio include the chapel at Incarnate Word, St. Gerard's, and St. Mary's Catholic Church. While research on the significance of each element is ongoing, this property meets landmark criteria 3, 4, 5, and 13, as defined in the Unified Development Code (Section 35-607).

The City of San Antonio seeks to protect properties determined to be eligible for historic designation by providing temporary safeguards as soon as a determination of eligibility is made by the Historic Preservation Officer. Per UDC Section 35-453, this letter serves as official notice of eligibility, and thus the property is subject to interim design controls as defined in the UDC for the lesser of 180 days of this notification or action by City Council on the recommendation for designation. During this period, if you wish to perform any work on the exterior of this property, written approval from the Office of Historic Preservation is required.

The landmark designation process is defined by UDC Section 35-606 and requires a hearing by the Historic and Design Review Commission, the Zoning Commission, and City Council. Local landmarks receive an "H" zoning overlay and all exterior changes are subject to design review per the Historic Design Guidelines. The City of San Antonio offers a Substantial Rehabilitation Tax Incentive for work completed on local landmarks. OHP periodically offers rehabilitation for historic properties through programs such as S.T.A.R. and Rehabarama; visit our website at www.sapreservation.com or call our office at 210-207-0035 to learn more.



OHP staff will help you navigate the designation process. Please reach out to case manager Jessica Anderson, jessica@SApreservation.com or (210) 207-7984, if you have any questions about this notice or the landmark designation case. We look forward to working with you to preserve this important cultural resource.

Sincerely,

Shanon Shea Miller

Sharon Gra Miller

Director and Historic Preservation Officer

Office of Historic Preservation

Photos provided by owner









Photos provided by owner





County of Bexan	Know All Men by These Presents:
Society of the second	
That I John Stevens les	reigner "Saw Autorio Building Supply Go"
of the County of Bexar	
of the County of VIX OY	and state Africa and for and in consideration of the sum of the su
). Vetrical
of the County of JUXOX and State	of Texas, the receipt of which is hereby acknowledged, have Granted, Sold, and Conveyed, and by
these presents do Grant, Sell and Convey unit	
	Mey Mey x heirs
and assigns, the following described property,	to-wit: Lots Mr. Mine (9) and Jon (10) Block Eight (8) Devision '13.
152% STY outs two the heat of	of Daw Quitonio, Canty of Bevar State of Texas, said lothe ach fronting in Montana street, and runing back parallel with Merquite Street
(94 750) Ninety four 75/100 fee	t + 4 4 4 4 4 4 11 11 11 11 11 11 11 11 11
,	
•	
и В	
/-	ti ₩
1	
	ers, improvements, hereditaments and appertenances to the same belonging or in any wise appertaining.
To Have and to Hold, all and singular,	the premises above mentioned, unto the said I Petricle Reis
	heirs and assigns forever; and do hereby bind preselfmy heirs,
executors and administrators, to WARRANT A	ND FOREVER DEFEND, all and singular, the said premises, unto the said of Go Vetrule Kis
soever lawfully claiming or to claim the same, o	r any part thereof.
WITNESSIM	nand at San Autorio Bixas Co Jevan this 4" agy of March A. D. 189 %
	fro J. Steven assigne San
	Chuforis Building Depply Company
The State of Texas,	to Ob a de Pile.
	BEFORE MER Panier P. Darl a votary Vublic find
in and for Sall County an	
Jan Jan Mark and the state of t	to be the person whose name of subscribed to the foregoing instrument, uted the same for the purposes and consideration therein expressed. As assigned of the Dan Gulonia Buil
= ding Dupply Company	GIVEN under my hand and seal of office, this day of March A. D. 1894
* 1543	Janes Plant
SEAL Not 3.	malon Bull Buca che to Man
The Chate of Toyan	May Public Dexarbanuty V Dexar
The State of Texas,	REFORE ME
in and for County	
	wife of
to be th	e person whose name subscribed to the foregoing instrument, and acknowledged to me that
heexecuted the same for the purposes a	nd consideration therein expressed, and the said
-0000000000000000000000000000000000000	having been examined by me privily and apart from her husband, and
	hershe the said
	lyed such instrument to be her act and deed, and deed deed deed that she had leed to consideration therein expressed, and that she did not wish to retract it.
to the posts and same for the purposes and	GIVEN under my hand and seal of office, this day of
1 1	2
SEAL }	The same of the same same same same same same same sam
The State of Texas,	
COUNTY OF BEYOR	I, THAD. M. SMITH, Clerk of the County Court of said County, do hereby certify
that the above instrument of writing, dated on t	he
for record in my office, thisda	y of March A. D. 1894, at M. o'clock a M., and duly recorded the 169 day.
of (IN Or M A. D. 189 4 , at 1	o'clock M., in the Records of said County, in Vol. No. 155, on page No. 196
/ ·	WITNESS my hand and the Seal of the County Court of said County, at office in San Antonio, Texas, the layzend year last above written.
u e	That M Amish
* SEAL }	Clerk County Court, Bexar County.
*	preman O. Parrera Deputy.

Whereof witness My hand and official Deal at office this 22 nd. day of May Add 1897.

Edeal Than W. Dmith lawly Clork Beyor County Teipas.

By John Staffenbeck Maying

Nicholas Lee W May Retrick M+ B. Lto John & Martin ,

State of Texas & This agreement, Made and entered lounty of Befor into this 10 th day of May A.D. 1897, by and between Micholas Lee Retrich and Mary Retrick his wife, of the lounty of Befor State of Texas, party of the rive part hereafter Styled owners and Jno. 6. Mortin of the bounty of Befor State of Lefas, party of the other part, hereafter Styled. Contractor.

Mitnesselle, Frat for and in Consideration of the Mutual Covernants. Agreements and Stipulations herein Contained, the said fro & Martin Contractor hereby agrees and binds himself to build, exect, Construct and Complete, in a good and workmanlike manner according to the plans and Specification therefor, furnished by F. B. Gaenelen and made a part of this Contract, as a story frame house of 7 womes whom the following describes seal estate, Situate in the leits of Sai automo learnty of Repar and State of Teyas, to-wit:

Loto Mine (9) + ten (10) Block Eight (8) Lliviour B of Rubdivision of the bily of Raw Autonio Begar to Degas Said lot fronts 52% ft each on Montana St + Run back parallel with Mesquite St 9475 ft for depth _____

Said Jus & Martin Contractor, agrees to furnish all the labor and Material for the Constructions of said house, and to Construct and deliver same to the Said owners within les days from the date of these presents, free and Clear of all lieus, Claims or encumbrance.

of any kind except as herein provided. In Consideration of the premises, and the said agreement of the said fino &. Martin Contractor, to so build and Levect Said house as aforesaid, the said Micholas See petrick & Mary Petrick owners as aforesaid, hereby agree to kay the said Jus & Martin Contractor, the lune of Two thousand three hundred + 1/100 Dollars, as follows: Eight hundred + Two Hollars on the 80 day of May 1897 and One thousand five o Too Mollars on the 12 th day of July 1897, Said Run of One thousand five hundred + Two Hollars, so to be kaid out Raid 12 th day of July 1897, being evidences by the Certain promiseory note of Said nicholas Lee Ketrich + Mary petrich owners, of even date herewith, payable to the said (fue & Martin Contractor or order ow July 12 to 1897 and bearing interest at the Nate of ten per cent per annum payable mouthly ou the last Laturday of each and every mouth, and providing that if default be made in the payment of any installment of interest thereon for by months after Dame becomes due, the rolobe principal, and interest thereon accourse, shall, at the option of the holder of laid note; become immediately due and payable, baid note Retaining ow express mechanics, Material Maris laborers, builders and Contractor's liew ou the real estate above described and the improvements thereon and to be erected thereon and providing further that said Nicholas Lee petrick I Many fetrick owners, will pay an additional per Cent ou full amount due as an attorners fee, if said note is placed in the hands of an attorner for Collections. and the Said Micholas Lee petrick + Many petrick owners, hereby grant and give to said fres. E. Monting Contractor, his Duccessors or assigns, and express Mechanics, Material Mians, builders and Contractor's.

liew ow Said land and all insprovements thereon, or that May hereafter, he feat thereon, to Recure the payment of Said Note and interest thereon according to its trust and effect. Said Nicholas Lee fectricle + Mary Setricle oroners, further Contract and agree to Reep the improve. Ments on said framises incured in the Surve of at least \$15000 Lollars, in Some Robert inducance Company to be Relected by Jus. E. Mortin Contractor or his Casigns. Mitmess our hands this 10 th day of May A. S. 1897.

Mitmess our hands this 10 th day of May A. S. 1897.

M. L. Micholas Lee Petrick

2. Micholas de Pétrich Mary Letrich Jus. E. Martin

State of Texas blowity of Regar Refore me Frank a aid a notary Rubic in and for Raid Counts and State, ou this day presonally appeared Nicholas Lee Letrick and Mary Petrick his roufe, known to me to be the persons voluse name are Subscribed to the foregoing instrument and acknow. ledged to me that they executed the sauce for the purposes and Consideration therein expressed and the Said Mary Petrick wife of laid Wicholas Lee Setrick having been examined by me privily and apart from her husband, and having the lane fully explained to her by me, she, the said har petrick acknowledges Such instrument to be her act and deed, and declared that the had willingly Digned the Sauce for the kurposes and Consideration therein expressed, and that she did not wish to reteact it. Livew under my hand and Deal of this office this 19 to day of May A. De 1897. Seal & Frank a. aid Wolary Rublic Begar brung Texas Unstate of Tufas

lounts of Defar Defore me, Frank A Lid, a Watary Public in and for Said bounts and State, on this day personally appeared Juo. E. Martin, known to me.

to be the person whose name is Subscribed to the foregoing instrument and he acknowledged to me that he executed the Same for the purposes and Cons Siderations therein expressed. Jiven under my hand and leal of office, this 20 th day (Seal) Frank a. aid, Notary Bublic, Byon County Topas. The State of Texas y County of Regar I cl, That W. Smith County Clerk of Raid Courty do hereby Contify that the foregoing sustrument of writing with its Certificate of Cuthente Cation was filed for legistration in my office ow the 20th day of May A. D. 1897 at 4 O'clock P.W. and duly recorded out the 24 to day of May A.W. at 11 Oclock Do. W. in the records of M+BL of Said County in book Volume I ow pages che testimony whereof wituess My have mon Cay of May A.D. 1897. Exect That W. Dnuth County Clerk Beyor County Topas. Py John Stappenberg superty My hand and Official Deal at Office this 24th S. A. R. E. B. + Loan asin boutract with Ada Rippe The state of Tegos This agreement Entered into County of Beyor [between The San antonio Real Estate, Building and Soan association, a body duly encorporated, of one part and Ada Rippe a ferre lole, of the other part, witnesseth: That Said Association hereby agrees and binds itself to build and Construct for the Said Ada Rippe, a feme Sole upon the lot hereinafter described in Substantial accordance with the plans and she Cifications, therefor on file with W. G. O'heil, Contractor Said lot being describes as follows to-wit: Silvated wither the Corporate limits

Petre C W, tailor W K Yost, r 1936 N Commerce. Petrich N Lee, sec Texas Builders' Supply Co, r 403 Montana. Petrie C T, electrician, r 220 S Alamo.

J. C. D		Fire Brick, Pressed Brick and Common Brick. SEWER PIPE, CHIMMEY PIPE ONIO CITY DIRECTORY	Telephone 411
Perryman I	V:11: TY	ONIO CITI DIRECTORY	
Persch Edw Persch Lena Persia Mich Persia Pable Persia Rocce	ard, bkpr, r 6 (wid Gustav), ael, tailor, 412), musician, r 4	, r 526 W Market. W Houston, r same. 418 Main ave.	243 Madiso
Persyn P, r	Frio City rose	ps, r 14 Simpson.	
CLAILO ALUI	ust, emiliar i	nkr, r A Grona. urner hall, r 814 Dawson	n.
Peschke Max	wks A Altm	wollson, r 814 Dawson	
Peteet J Wa	ton depute (High school, r 214 Ave	E.
Peter John.	Drewer City B.	oming, r same.	SOIL.
		ITANA	
Peters Augus	t. news act S	shops, r 1126 N Cherry.	
			7.
Peters Emil.	Dainter r 1196	r 1905 W Commerce.	
Torong Profett	ce (Wid Anoma	(1) 1100 NT (N	
Peters Lena.	bkpr Nie Peter	ps, r 1126 N Cherry.	
T CICIS IMPHO	VI 100 " 610 D		
Peters W C, e	ng, r 421 W I	enton. 124 Zavala, r 422 Zavala.	See page 83
Peterson Albe	rt ir r A Pot	waston.	
Peterson Chris	rt sr, r 210 Ca stina (wid), r 1	dwallader.	
COULDON IN	ICI IWI/I LAND	.1 1002 117 0	
Peterson Godf Peterson H.D,	I I I I I I I I I I I I I I I I I I I	16 Dolorosa, r 2105 Mo	nterev.
Peterson Jim	c). r 1415 W	Comme	
cicison John	malarman	A Ca D	PP 77
Peterson Juliu Peterson Pearl	s, driver F L	Town, r same.	itos.
eterson Peter	eno City Rus		
TOUR TOUR	r (c), wks H D r (c), barber,	K	herry.
etit Chas, clk.	r 222 Brook	1 211 Kuiz.	
etit Leon, mac	chinist S P che	ps, r 222 Brooks. r 1936 N Commerce	
Latin Strate	or W I Lost,	r 1936 N Commores	

Sewer Pipe, Roofing Felts. 207-209 Main Ave.

Fransact a General Land Business. You will do well to consult us.

SAN ANTONIO CITY DIRECTORY

Petry Christian, r 444 S Alamo. Petry Erwin, shoemkr, 444 S Alamo, r same. Petry William, driver Dullnig Grocer Co, r 115 Oleander Petsch John J, blacksmith, 126 Nacogdoches, r 315 E Crockett. Pettey J M, druggist, r cor W Romana, Slocum Place. Pettey M E Mrs, grocer, 3403 S Flores, r same. Pettey Philemon H, hackman, r 3403 S Flores. Pettey P H, painter, r 715 Dakota. Pettis Sam B, eng SPRR, r 425 Ninth. Pettit Annie (wid C H), r Laclede hotel. Petty B D F, wks S P shops, r 429 Sherman. Petty Jonathen D, stockman, r 429 Sherman. Peuker Amalie (wid Ernest), r 1406 Zavala. Peuker Hedwig, wks Mahncke hotel, r same. Peuker Joe, blacksmith H Baetz, r 1406 Zavala. Peyran C A, brakeman S P R R, r 409 Milam. Pfaendler Stanislaus T, cook Crystal, r 103 Kansas. Pfannkuche H C, fireman S P R R, r 913 N Mesquite. Pfefferling Abram, stockman, r 501 W Elmira. Pfetferling E (wid Edward), r 501 W Elmira. Pfefferling Edgar, stockman, r 501 W Elmira. Pfefferling Henry, stockman, r 501 W Elmira. Pfefferling Jose, clk Joske Bros, r 403 Montana. Pfefferling Rudolph, r 501 W Elmira. Pfeiffer Adolph, wks Chas Smith, r 643 Lombrano.

Pfeiffer Adolph, peddler, r 708 N San Marcos. Pfeiffer Ed, wks Liberty Mills, r 708 N San Marcos. Pfeiffer Frank, clk Mrs C Meyer, r 902 Dreiss. Pfeiffer Franz, ship elk Tips Hardware Co, r 211 Bowie.

PFEIFFER FREDERICK C, baker, fine cakes, candies, coffee cake a speciaity, 444 E Com. r 440 E Commerce.

Pfeiffer Henry C jr, dairy, r H C Pfeiffer sr. PFEIFFER HENRY C sr, dairy, r S Hackberry, below city.

Pfeiffer Hermann, contractor, r 219 S Mesquite. Pfeiffer Henrietta Miss, r Wm Zizelmann.

Pfeiffer Herman, wks S A Mill Co, r 708 N San Marcos.

Pfeiffer J, caller S P shops, add same. Pfeiffer Jacob, elk, r 307 Dwyer ave.

PFEIFFER JOHN, druggist, 317 W Commerce, r 307 S Presa.

Pfeiffer Julius, r 219 S Mesquite.

Pfeiffer Louisa (wid John), r 708 N San Marcos. Pfeiffer Ludwig, printer, r 219 S Mesquite.

Pfeiffer Otto A, teacher public school, r Henry C Pfeiffer sr.

Pfeiffer Paul E, wks H C Pfeiffer, r same. Pfeiffer Paul J, r Henry C Pfeiffer sr.

Pfeiffer Philip A, wks H C Pfeiffer sr, r same.

Pfeiffer Sidney (Goodman & Pfeiffer), r 409 Camden.

Pfeiffer William, wks Liberty Mills, r 708 N San Mareos.



C

170 Agent for Gur-ney "Cleanable Commerce St.

322-324 E HOUSTON.ST.



Original located at the Dolph Briscoe Center for American History, University of Texas at Austin



November 20, 2019

Jag Santha 403 Montana St San Antonio TX 78203

Re: 403 Montana St San Antonio, TX 7203 Foundation and Frame Observation Report Date of Inspection: July 6, 2019

Legal Description: NCB 604 Blk B Lot 9 & W 26.04 FT of 10

To whom it may concern,

Scope:

Our office was contacted to perform an evaluation of the foundation and frame at the above referenced address. The evaluation was limited to a visual inspection of the exterior and interior of the property. Projecta Engineering, PLLC had no access to the original construction documents. There were no buildings plans reviewed, soil samples taken, soil tests performed, nor were invasive procedures employed.

The objective of this report is to determine if the foundation and frame are performing their intended function.

Building Characteristics:

Main Entry Faces: For the purpose of this report the structure faces north.

Estimated age of the house: 119 years

Number of stories: 2

Type of Construction: The house is a two-story dwelling, wood framed.

Foundation Type: Pier and beam

Drainage Observations: The property appears to drain northeast to southwest.

Cosmetic Damages:

Cosmetic damages where encountered during our inspection that would be associated with settlement (i.e. masonry, sheetrock cracks and similar distress are partially attributed to shrinkage of materials due to change in moisture conditions). In order to determine how much movement has occurred; copies of the Final Grade Certification to include the original slab elevations would be informative.

Foundation Movement:

Our relative observations indicate that the foundation has failed (some areas resting on grade), with lack of support members. Our elevation measurements range from 0.00 ft to -2.5 ft. (-30 inch deflection)

Frame:

The frame work observed appeared unstable. Several issues were encountered such water damage, excessive tilting (racked frame), and overall unsafe conditions due to rotten wood members through the first and second stories.

Conclusion:

In evaluating the foundation and frame, structural integrity considers the capability of the foundation and frame to support its design loads. Lack of structure integrity may be indicated by excessive deflection, cracking, collapses, and loss of sections, excessive tilting and unstable conditions.

Based on my experience, knowledge, information and belief, the stated constructions that we observed is unstable, with lack of support and in need of reinforcement.

Surface water should drain away from foundation walls. Drainage can be improved with grading and shall fall a minimum of 6 inches within the first 10 feet.

Important Limitations:

The opinions given in this report are based on my assessments made at the time of the review. The items observed during the site visit represent general conditions and do not necessarily represent all defects that may be present. The positions and conditions of foundations change continuously due to weather, vegetation, drainage and other factors. This report, including the conclusion, is based on the condition of the property at the time it was inspected.

I further certify that the findings and conclusions in this report have been, to the best of my knowledge, and based upon my assessment and review of the data made available at the time of the review. No responsibility is assumed for any events that occur after the inspection and submission of this report and no warranty, either expressed or implied, is made or given with respect to the suitable purpose of any portion of the subject property, need for repair or further performance of the foundation, structure, vegetation and soils at the subject property.

Opinions and comments stated in this letter are based upon the apparent performance of the structure at the time of the observation and the experience and knowledge of the inspecting engineer. No guarantee or warranty as to the future life or performance of the structure or any component thereof is intended or implied.

Respectfully,

Carmen C. Groth, P.E., PMP,



PICTURES





LAND DEVELOPMENT

INSPECTIONS TEXAS REGISTERED ENGINEERING FIRM F-17675 cgroth@projectaengineering.com 210-380-0060

Projecta Engineering, PLLC 403 Montana St - Frame & Foundation Observation Report













DDC SITE VISIT: 403 MONTANA

11 December 2019 | 4:45 PM

Summary prepared by the Office of Historic Preservation's ScoutSA Program

The property at 403 Montana is a one-and-a-half-story Queen Anne residence built in 1897 for Nicholas Lee Petrich of Petrich-Saur Lumber and designed by Frederick Bowen Gaenslen. It is located in the Alamodome Gardens neighborhood of City Council District 2. Jagath Santha currently owns the property. Nicholas Lee Petrich founded the Petrich-Saur Lumber Company in 1907 and served as its first president. The company was responsible for numerous houses and neighborhoods during San Antonio's building boom in the 1920s. He remained president of the lumber company until his death in 1933. Petrich-Saur Lumber remained in business until 1976. Frederick Bowen Gaenslen, a noted practitioner of Romanesque ecclesiastical architecture, was commissioned in the design of many Catholic churches and related buildings in Texas. He began practicing architecture in San Antonio in 1894 with his cousin Francis J. Bowen before starting his own practice in 1897. He was active until about 1931. Examples of his work in San Antonio include the chapel at Incarnate Word (1907); Our Lady of the Lake Convent (1907); St. Anthony Catholic School (1909); St. Gerard's church, rectory, and school (1921-22); and St. Mary's Catholic Church (1924). The house at 403 Montana represents an early example of Gaenslen's work in San Antonio. Gaenslen died in 1941.

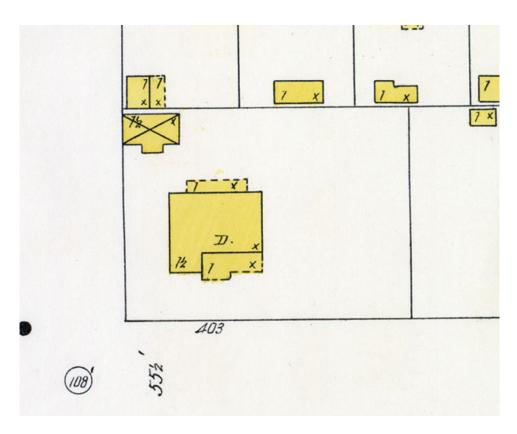
The house includes many characteristics of the Queen Anne style, namely heavy turned columns with solid spandrels on the porch, an asymmetrical façade, shingles and other decorative exterior finishes to avoid smooth-walled appearance, a recessed upper-floor porch, brackets accentuating overhangs, and a second-story porch over entry.

Eligible Criteria under UDC 35-607(b):

- 3: Its identification with a person or persons who significantly contributed to the development of the community, county, state, or nation; the house was built for Nicholas Lee Petrich
- 4: Its identification as the work of a master builder, designer, architect, or landscape architect whose individual work has influenced the development of the community, county, state, or nation; the house is an early example of the work of prominent local architect Frederick Gaenslen, who practiced from 1894 to about 1931.
- 5: Its embodiment of distinguishing characteristics of an architectural style valuable for the study of a period, type, method of construction, or use of indigenous materials; 403 Montana is an example of a Queen Anne-style residence.
- 13: It bears an important and significant relationship to other distinctive structures, sites, or areas, either as an important collection of properties or architectural style or craftsmanship with few intrusions, or by contributing to the overall character of the area according to the plan based on architectural, historic or cultural motif; Alamodome Gardens, historically known as Historic Gardens, has been identified by staff as an eligible local historic district.



Primary elevation of 403 Montana



Snip from 1904 Sanborn Fire Insurance map, vol. 2, p. 130

DATE: 11 Dec 7019 HDRC Case# 2019 - 786
ADDRESS: 403 Montana Meeting Location: on 617
APPLICANT: OHY
DDC Members present: Matt Bannan Jeff Fetzar
Staff present: Julian Andron, Janua Italy
Others present: John Lava Commare rep)
REQUEST: Hotma landmare designation
COMMENTS/CONCERNS:
Fetzer: Stairesse next to rearpate (addition)
Bonnan: Rezerns for dam;
Hay: Future hard - not compat y proposed
Now use.
Fetzer: zerre ujantena - mil take money
to repair, but it's double.
Pronuman: Eccond- floor proch enloced later.
Fetter: concur uf findings, would love to
au interno.
COMMITTEE RECOMMENDATION: COMMENTS/STIPULATIONS:
The same of the same of the same of the
Committee Chair Signature (or representative) Date

structure of vootrop structure.

Bonnani omer?

Hay: Ing souther. We haven't more up him be Rive.

Constitution of the grant of the second section in the second

CONTRACT AND A SECTION OF THE PARTY OF THE P


Lown: Decision tuday?

Hay/ Bomman' Naget wednesday.

-> Addition to east

TRACTOR STREET, NOT BEEN AND STREET

Aleton H. have a graph of



December 18, 2019

STATEMENT:

Historic and Design Review Commission, City of San Antonio

RE: Item B-23: 403 Montana

HDRC Case No.: 2019-736

The Conservation Society concurs with OHP staff recommendation that 403 Montana is worthy of being found historically significant. This Queen Anne house is a fine example of noted architect Frederick Gaenslen's early work in San Antonio. He went on to design some of the city's most significant churches, including St. Mary's Church, St. Gerard's and the chapel at Incarnate Word, among others. Moreover, his client, Nicholas Lee Petrich, played a significant role in developing many of the 1920s neighborhoods we now find historic. 403 Montana surpasses the threshold necessary for designation as an historic landmark, and we urge you to vote accordingly.

Respectfully Submitted,

THE CONSERVATION SOCIETY OF SAN ANTONIO