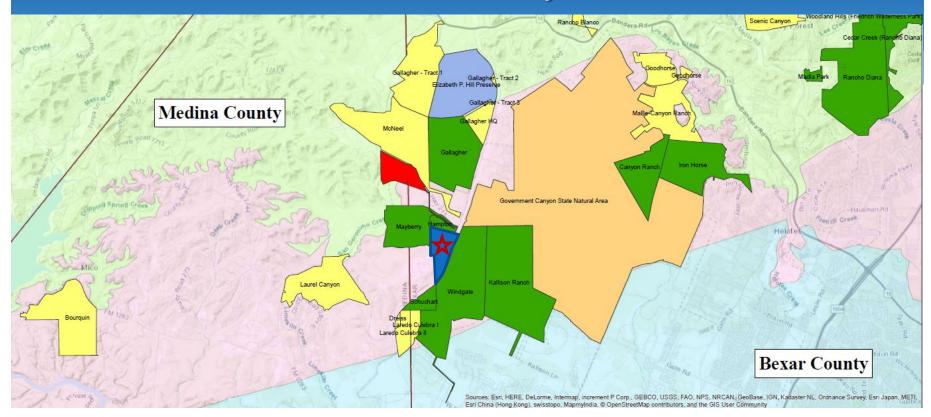


#### Conservation Advisory Board September 22, 2021



Highway 211/Hampton Property
Stein Real Property
Maverick Springs Ranch/Schneider Property

## Highway 211/Hampton Property (~126 Acres) Bexar County



# Highway 211/Hampton Property (~126 Acres) Bexar County

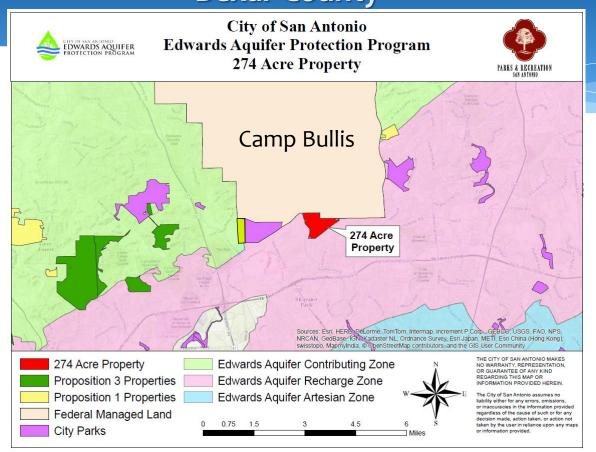


## Highway 211/Hampton Property (~126 Acres) Bexar County

- > 126 acres located in Recharge Zone
- ➤ 50% of SET Model
- Located across and adjacent to TPWD/Government Canyon State Natural Area properties acquired under Prop 3
- Owner seeking fee simple sale only
- CAB previously evaluated in 2012 and 2016
- Potential for partnership with TPWD for acquisition and inclusion as part of GCSNA



#### Stein Real Property (~274 Acres) Bexar County

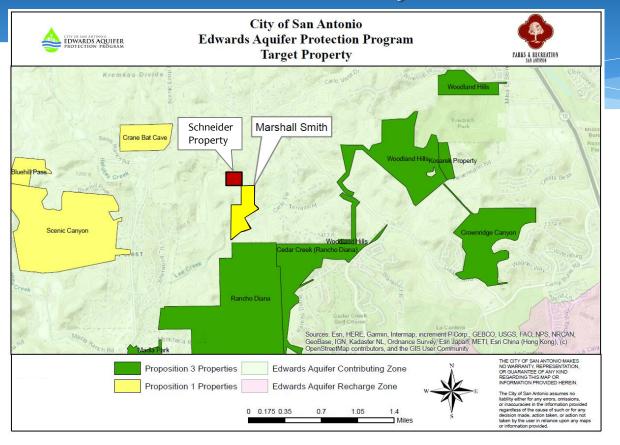


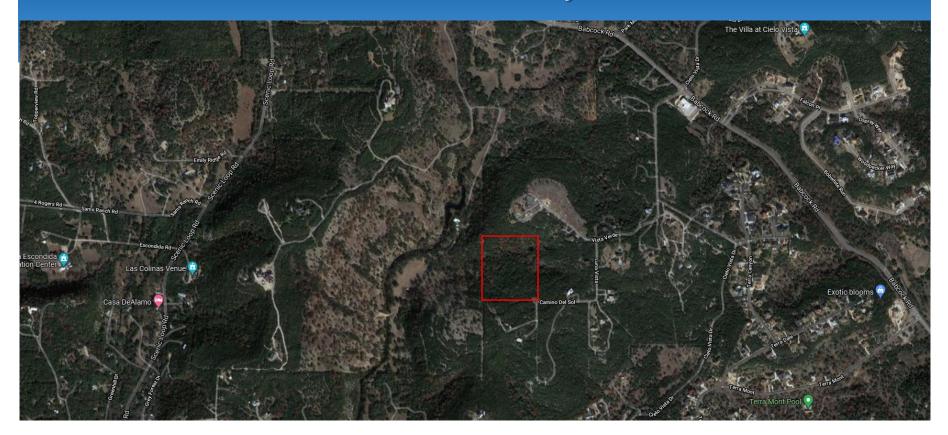
## Stein Real Property (~274 Acres) Bexar County



### Stein Real Property (~274 Acres) Bexar County

- ➤ Three parcels totaling ~274 acres located in Recharge Zone and adjacent to Camp Bullis
- ➤ Top 10% of SET Model
- Compatible Lands Foundation very interested in partnering with EAPP for combined REPI/COSA conservation easement
- Owner initially seeking dense residential development; may be willing to consider dividing property into 5 or 6 50-acre luxury home sites with conservation easements
- CLF appraisal completed; Owner group still considering CE process
- ➤ Potential REPI partnership w/owner approval to proceed





- > 15 acres located in Contributing Zone
- ➤ Top 10% of SET Model
- Located north of Rancho Diana and across the street from 48- acre Marshall Smith Property protected in 2021
- Owner seeking conservation easement; has owned property since 1972 and listed in Federal Register
- Contains two (2) documented caves; numerous other karst features on the property
- Seeking Stage 1 Consideration



